

XXVII FIG CONGRESS

11-15 SEPTEMBER 2022 Warsaw, Poland Volunteering for the future – Geospatial excellence for a better living

Operationalizing Modern Cadastre with GIS (11344)











Global Standards, Frameworks, Initiatives, Models, Data.....

Global vision for improving our lives,,,,,








































UNGGIM – Integrated Geospatial Information Framework (IGIF)

A Framework for Implementing Modern SDI

The Integrated Geospatial
Information Framework
provides a basis and guide for
developing, integrating, and
strengthening geospatial
information management.



Framework for Effective Land Administration (FELA)

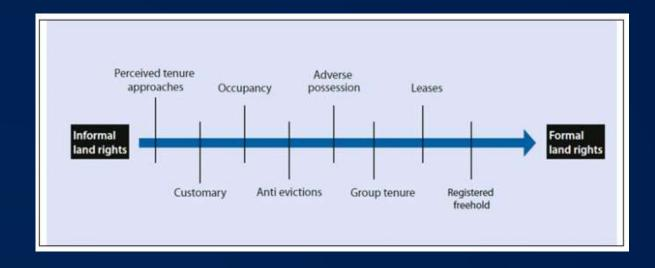
Applying IGIF to Land Administration,,,,,



A reference for developing, reforming, renewing, strengthening, modernizing, and monitoring land administration

Continuum of Rights

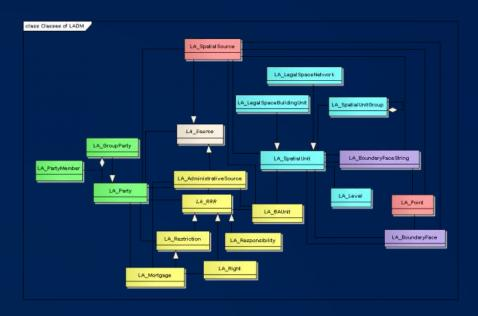
Helps understand and communicate tenure systems....




The continuum of land rights is a concept or metaphor for understanding and administering the complexity of land rights.

Land Administration Domain Model (LADM)

Standardizing technology communication in land administration,,,,,






ISO 19152:2012

LADM attempts to align both: the data model provides a standardised global vocabulary for land administration.

Voluntary Guidelines on the Responsible Governance of Tenure

Internationally negotiated framework to improve land governance,,,,,



Voluntary Guidelines on the Responsible Governance of Tenure (VGGT) are a global norm of reference in the governance of land tenure. The guidelines outline principles and practices that governments can refer to when making laws and administering land, fisheries, and forests rights.

FIG Publications and Research

Meaningful research and practical guidelines,,,,,




Fit-for-Purpose Land Administration
Property Taxation for Developing Economies
Best Practices for 3D Cadastres
Cost Effective Precise Positioning with GNSS

The FIG Profile

.

Land Administration for Sustainable Development

Global Land Administration Systems and Principles,,,,,




The book shows how to help ensure social equality, economic growth, and environmental protection through holistic land management.



A Lot of Great Books.....

We all have great libraries,,,,



Operational(ize)

op·er·a·tion·al

äpəˈrāSH(ə)n(ə)l/

adjective

in or ready to use

relating to the routine functioning and activities of a business or organization

-ize

Suffix make or become

Modern(ize)

mod·ern

'mädərn/
adjective

Relating to the present or recent times as opposed to the remote past

-ize

Suffix make or become

Necessary Conditions for Successful Operationalization

GIS is Geospatial Infrastructure,,,,

Open/Transparent

Current and Accurate Data

Multiple Data Sources

Configurable

Standards-based

Sustainable, Scalable, Stable, Secure

Interoperable

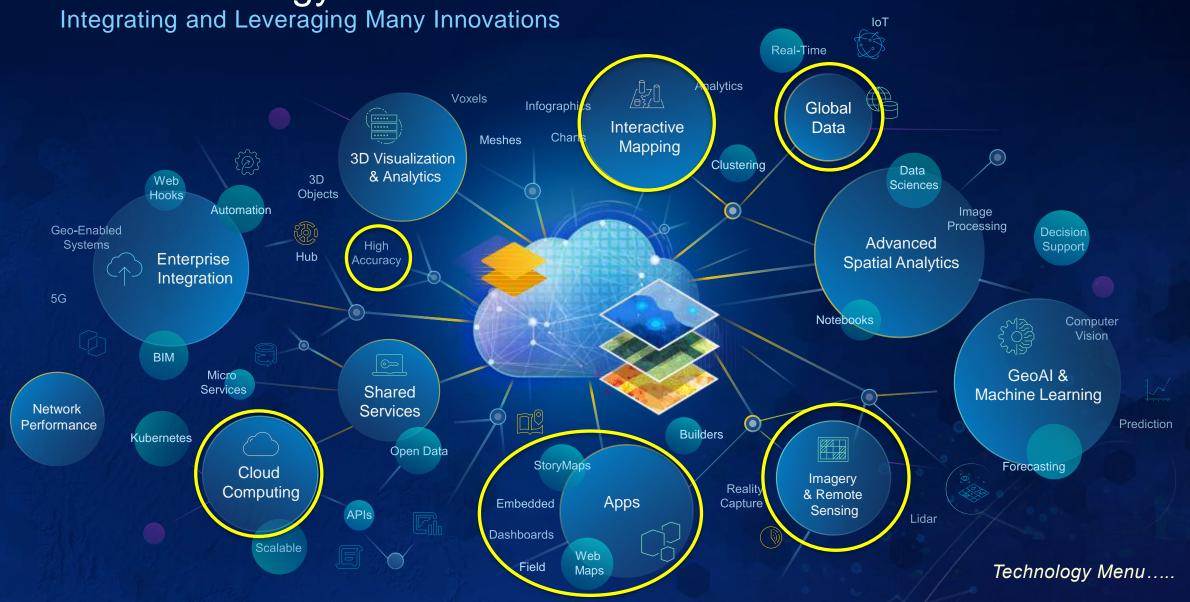


Future-Proof Systems with Modern Technology

GS Comprehensive Geospatial Infrastructure



GIS Technology Is Interconnected Innovation Infrastructure



Global Basemaps and Data in GIS

Basemaps Soils

Agriculture Topo Maps Addressing

Ecology Sentinel Earthquakes Traffic Rainfall Geology Vegetation Roads

Imagery Scientific Demographics

Stream Landsat Species NAIP Planes Lifestyle

Water MODIS Biology Elevation POIS

Land Cover Protected Areas

Distribution

Hazards Climate DigitalGlobe **Floodplains** Weather Historical Landscape Oceans Stream Forecasts


Population Boundaries OSM

Sea Temperature

Wildfires

Railroads

Millions of Maps and Layers



Standards-based GIS

LADM **Open Standards** and Formats XLSForm **KML WFS GML** WCS www WMS SQL **IFC** Web Scene (I3S) **OPENDAP** SLD SOAP **WMTS** LERC LAS **JSON CSW WPS INSPIRE** REST WaterML OGC[®] Shapefiles NetCDF Principal Member ISO GeoPackage OneGeology CityGML

Systems Integration

Adobe Creative Cloud SharePoint

SQL Server Azure Jupyter Notebooks

Power BI Netezza Teradata

AWS Python R

AutoCAD SAP HANA

IBM Cognos

Oracle

Legal Interoperability/ Data

Interoperability

Semantic Interoperability

Technical Interoperability

Open Software

MS Office

Open APIs & SDKs

Extensible Architecture
Embeddable Components

Open-Source Contributions (500+)
Open-Source Integration

Open Data Access

Future-Proof Systems with Standards

GIS Supports Multiple Use Patterns

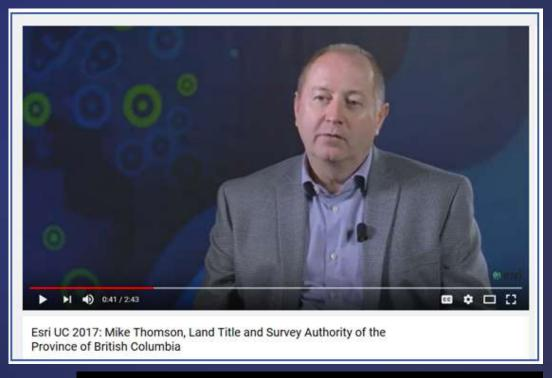
From Fit-for-Purpose to Enterprise Cadastre.....



Province of British Colombia, Canada - LTSA



- ParcelMap BC Project:
 - 944,735 Km²
 - 2.6 M parcels
 - 35,000 control points
- Incremental migration from multiple sources
- Create single authoritative parcel fabric from 188 data sources
- "Create, Validate and Submit" electronic submission process of survey plan dataset
- Customer oriented: Online services



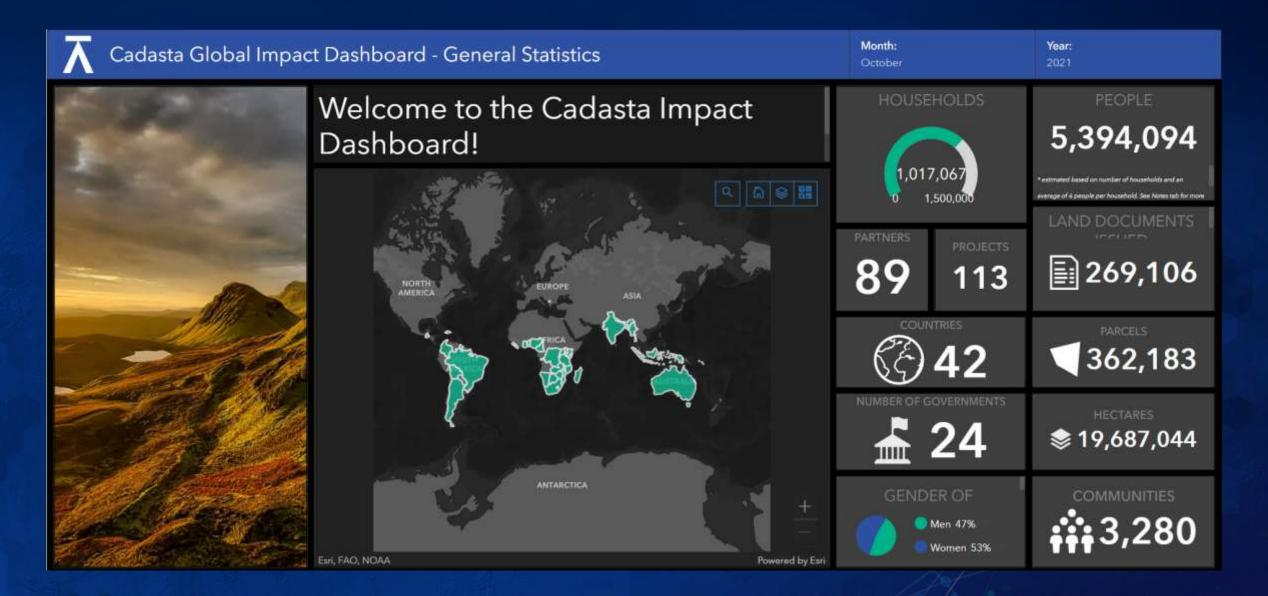
Land surveyors are doing their research quicker ... doing it easier, and ... actually getting more information.

LADM on GIS Infrastructure

Leveraging COTS Apps and Global Data,,,,



Cadasta



Odisha India





https://www.esri.com/about/newsroom/blog/how-one-million-people-in-indias-odisha-slums-gain-land-rights/

Kadaster International

Providing security during reconstruction in Nepal


Post conflict areas need sustainable empowerment







Colombia





https://www.esri.com/about/newsroom/blog/how-one-million-people-in-indias-odisha-slums-gain-land-rights/





https://www.esri.com/about/newsroom/blog/how-onemillion-people-in-indias-odisha-slums-gain-land-rights/

- Technology Innovations and Inventions Will Continue (and at an increased rate)
 - Faster, Cheaper, Smarter, Better.....
- GIS Operationalizes Good Research and Pilot Projects
 - Global Data
 - Apps, Tools and Geospatial Infrastructure
- Standards Enable Faster and Repeatable Deployments
 - Leveraging past research and experiences
- New Opportunities and Technology Capabilities Will Continue

GIS Operationalizes and Modernizes Land Administration.....

Geospatial Infrastructure enabling secure, scalable, sustainable land systems....

