

11–15 SEPTEMBER 2022 Warsaw, Poland Volunteering for the future – Geospatial excellence for a better living

What the Future Holds for the Banca del Dato Immobiliare? –
Insights and Reflections















11–15 SEPTEMBER 2022 Warsaw, Poland

Volunteering for the future – Geospatial excellence for a better living

The Banca del Dato Immobiliare (BDI) is a database of potential real estate valuation comparables derived from previously contracted title transfers categorized by location (sectors), destination, and other usable parameters. The comparables were sourced out from the entire territory of Ascoli Piceno and other bordering municipalities

It was designed in response to provide valuations, appraisals and reports that are compliant to:

- International Valuation Standards
- Real Estate Valuation Code by Technoborsa,
- the ABI Guidelines
- UNI 11558/2014
- UNI 11612/2015

### BANCA DEL DATO IMMOBILIARE

I GEOMETRI DI ASCOLI PICENO ANTICIPANO IL FUTURO









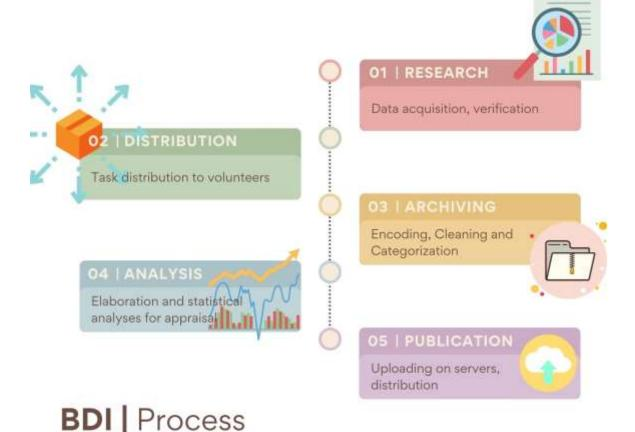






11–15 SEPTEMBER 2022 Warsaw, Poland

Volunteering for the future – Geospatial excellence for a better living



The primary objectives of BDI are:

- a) to provide credit lending institutions greater transparency and reliability in valuation and appraisals;
- b) to create a strategic tool in support of real estate operators;
- c) Redefine how real estate valuation are carried out with use of the scientific method base on the requisites presented in IVS;















11-15 SEPTEMBER 2022 Warsaw, Poland

Volunteering for the future – Geospatial excellence for a better living

### 2014

Project BDI MoA and introduction to land professionals

#### 2020

Partnership with Stimatrix and transformation into Ascoli ForMaps

### **BDI** | Timeline

#### 2012-2014

Project design

#### 2015-2019

Growth phase and local server archiving

#### 2022 - FUTURE ?

15000 data are registered. what happens now?

### **Keypoints:**

- a) Project BDI relies heavily on volunteerism.
- b) Trying to "gatekeep" the data proved to be counterproductive.
- c) Collected data grew from 36 in 2015 to 3468 in 2021.
- d) Integration with other open-source data shows more potential.
- e) Sharing is caring.













11-15 SEPTEMBER 2022 Warsaw, Poland

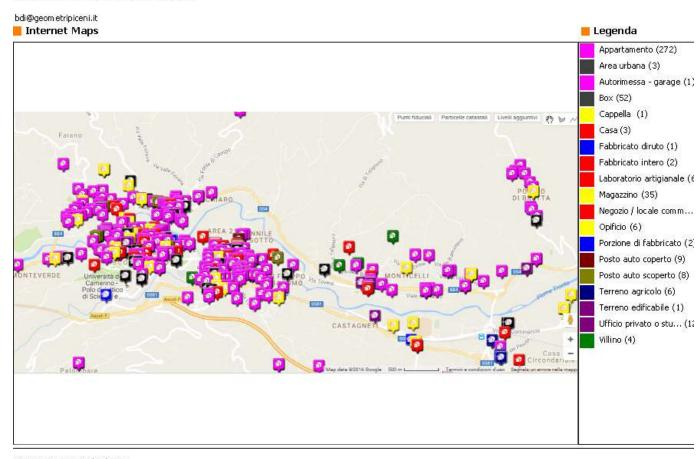
Volunteering for the future – Geospatial excellence for a better living

BANCA DEL DATO IMMOBILIARE
Collegio dei Geometri e G.L. di ASCOLI PICENO

bdi@geometripiceni.it



BANCA DEL DATO IMMOBILIARE
Collegio dei Geometri e G.L. di ASCOLI PICENO



ASCOLI PICENO, 28/10/2016

ASCOLI PICENO, 28/10/2016







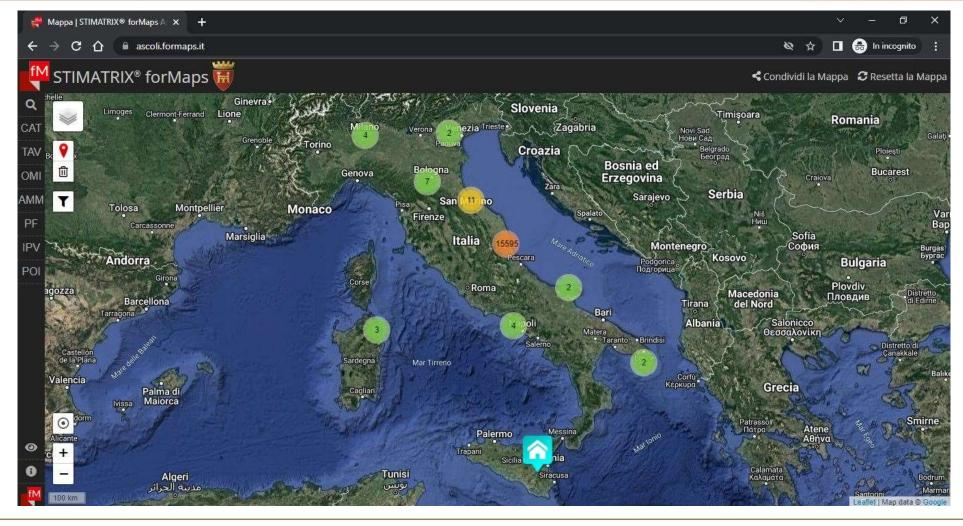






11–15 SEPTEMBER 2022 Warsaw, Poland

Volunteering for the future – Geospatial excellence for a better living









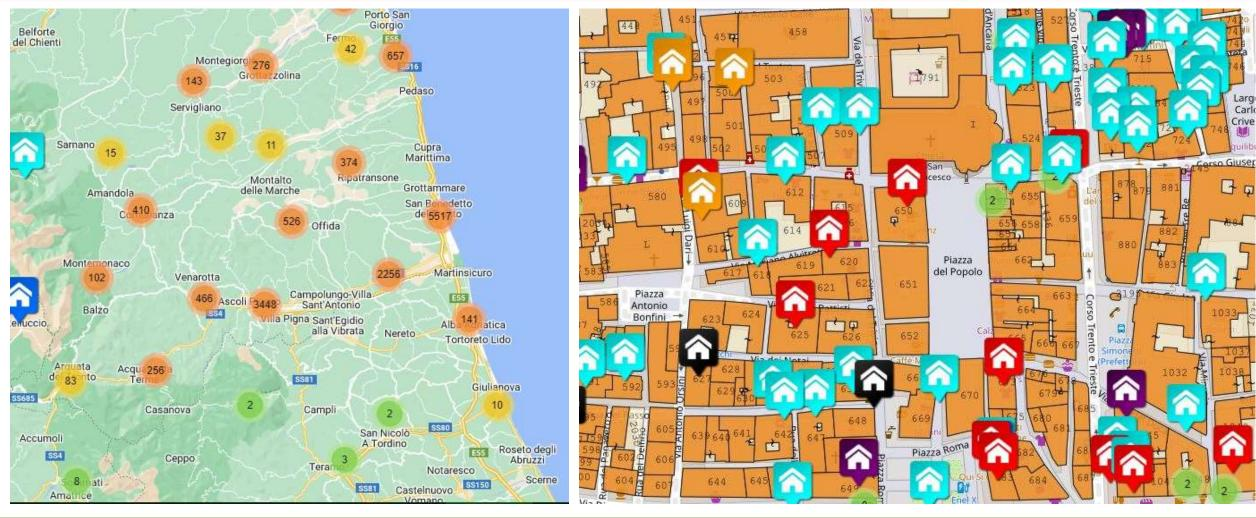






11–15 SEPTEMBER 2022 Warsaw, Poland

Volunteering for the future – Geospatial excellence for a better living













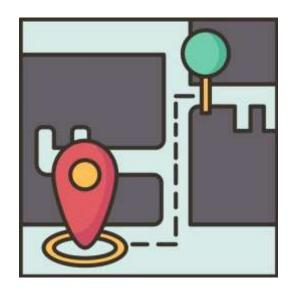


11-15 SEPTEMBER 2022 Warsaw, Poland

Volunteering for the future – Geospatial excellence for a better living

#### Reflections:

- Improve the way data are collected -> Digitized.
- Provide volunteer trainings to lessen errors.
- Extend the definition of features that are being collected.
- Extend the use of BDI data to policy makers and public offices.
- Bridge the Digital Gap, Identify Trends















11-15 SEPTEMBER 2022 Warsaw, Poland

Volunteering for the future – Geospatial excellence for a better living

# Thank you for your attention!

### **CROMWELL MANALOTO**

Geometra | Surveyor

349/1610645 cromwell.manaloto@libero.it









