Support Activities for the Development of a Sustainable Geospatial Information Management by Kadaster

Presented at the File Compress 2022, poland Presented at the 2022 in Warsow, Poland 1-15 semiconted Ster

presented by Dr. Eva-Maria Unger

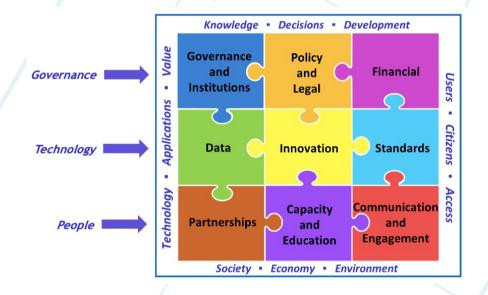


The second secon

UN-GGIM Global Geospatial Frameworks

Sustainable development demands effective land administration

Integrated Geospatial Information Framework



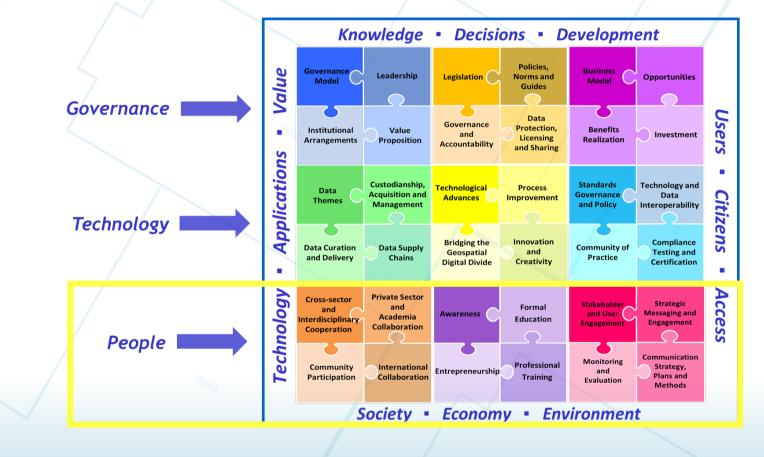
- Overarching Framework adopted at 8th Session
- Implementation Guide 2020 adopted at 10th Session
- 9 Strategic Pathways
- 36 Key Elements
- IGIF

Framework for Effective Land Administration



- Adopted at 10th Session
- FELA is fully aligned with the IGIF*
 *I: Accountability; IX: Advocacy and Awareness
- FELA implements the IGIF for the land sector
- FELA

Integrated Geospatial Information Framework



kadaster

Online Webinar Series with StateGeoCadastre Ukraine November 23rd to 25th 2020



Private Sector

and

Academia

Collaboration

International

Collaboration

To undertake several collaborative deep-dives, via webinars, into specific IGIF strategic pathways, and the Implementation Guide, as they may apply to Ukraine.

The webinars focused on the IGIF strategic pathways:

Strategic Pathway 4: Data,

Strategic Pathway 6: Standards; and

Strategic Pathway 9: Communication and Engagement.

Participants: around 25 - 30 participants

kadaster

Cross-sector

and

Interdisciplinary

Cooperation

Community

Participation

IGIF Workshop under SPATIAL II Skopje, North Macedonia February 4th to 8th 2020





Private Sector

and

Academia

Collaboration

International Collaboration

kadaster

Cross-sector

and

Interdisciplinary

Cooperation

Community

Participation

Workshop aimed to introduce participating organizations to the IGIF in terms of overarching aim, structure, content, implementation, and further its use within a given organisational context, and across the Western Balkan region more generally. It provided also a contemporary and useful exchange and shared language for the upcoming work in SPATIAL II.

Participants and Partnering Organisation: around 25 - 30 participants

State Authority for Geospatial Information from Albania Federal Administration for Geodetic and Property Affairs from Bosnia – Herzegovina Republic Administration for Geodetic and Property Affairs from Republika Srpska Kosovo Cadastral Agency Real Estate Administration from Montenegro Republic Geodetic Authority from Serbia State Cadastre Agency from Albania Agency for real estate cadastre Eurogeographics Kartverkert Lantmäteriet

IGIF Workshop under SPATIAL II Skopje, North Macedonia February 4th to 8th 2020





Private Sector

and

Academia

Collaboration

International Collaboration

kadaster

Cross-sector

and

Interdisciplinary

Cooperation

Community

Participation

Workshop aimed to introduce participating organizations to the IGIF in terms of overarching aim, structure, content, implementation, and further its use within a given organisational context, and across the Western Balkan region more generally. It provided also a contemporary and useful exchange and shared language for the upcoming work in SPATIAL II.

Participants and Partnering Organisation: around 25 - 30 participants

State Authority for Geospatial Information from Albania Federal Administration for Geodetic and Property Affairs from Bosnia – Herzegovina Republic Administration for Geodetic and Property Affairs from Republika Srpska Kosovo Cadastral Agency Real Estate Administration from Montenegro Republic Geodetic Authority from Serbia State Cadastre Agency from Albania Agency for real estate cadastre Eurogeographics Kartverkert Lantmäteriet

FELA – Digital Transformation Jakarta, Indonesia – project ongoing



kadaster

Pathway	Opportunities and Challenges
Governance, Institutions and	Vision for ATR/BPN digital transformation that is holistic Digital transformation champions at multiple levels
Accountability	Alignment of digital strategies with ATR/BPN and with external stakeholders
Law and Policy	Legislative and regulatory harmonisation Assessment of a positive system of land registration Ensuring workable, enforceable, and are adequately resourced law
Finance	Sustainable business model post-2025 Government business enterprise model exploration Audit and assessment of PPP service models Performance metrics redesign around benefits realisation and SDGs
Data	Vision for data governance across ATR/BPN, post-2025 R&D audit and review on cadastral and land registration data Fast-tracking mapping 126M parcels by 2025 (keep going!) Developing and implementing better quality assurance standards Ensuring a robust federated database infrastructure is developed
Innovation	Formalised innovation bench making program across ATR/BPN Incentive schemes at all levels Formalise R&D collaborations across sector Digital divide audit
Standards	Audit governance of standards in ATR/BPN Assess range of technology and data initiatives in terms good practices Development of both internal and industry-wide certification protocols Fostering of a community of practice to support awareness raising



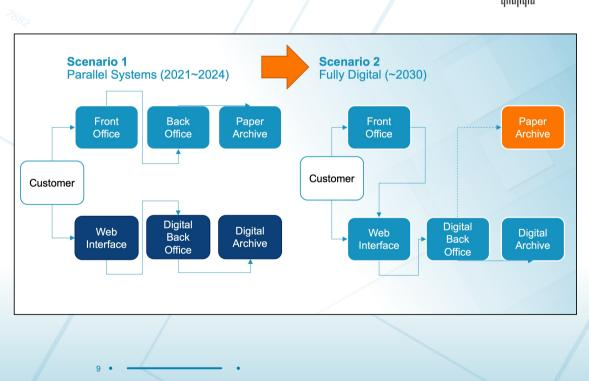
Strength-Opportunity Strategies		Strength-Threat Strategies • Fund review of digital transformation, land registration and digital divide • Use ending WB project to trigger processes to develop a sustainable business model. • Fund camagin for further awareness raising in regions • Fund staff internal training and development program		
		divi • Use	Weakness-Threat Strategies partnerships to improve land registration digital te understandings the digital divide issue to Lobby for improved ing and external perceptions	

FELA – Digital Transformation

Yerevan, Armenia – project ongoing



kadaster



կադասգորի կույիսե

Implementing the Framework for Effective Land Administration

Sustainable development demands effective land administration

The selection of participants was restricted to European countries, with an existing relationship with EuroSDR and/or UN-GGIM Europe.

Participating countries:

- Austria. •
- Belgium,
- Bosnia & Herzegovina, Luxembourg,
- Bulgaria,
- Cyprus,
- Czech Republic,
- Denmark.
- England and Wales,
- Estonia.
- Finland.
- Germany, •

The participating countries represent all regions of Europe: Central and Eastern, Northern, Southern and Western Europe.

- Italy,
- Latvia.
- the Netherlands.
- Portugal,
- Scotland. •
- Slovenia. •
- Spain,
- Sweden
- Switzerland. •

In total 21 countries participated

* * *

Implementing the Framework for Effective Land Administration

Sustainable development demands effective land administration

- Online survey approach aimed to create an overview of the different stages of awareness and uptake of the FELA by the Members of EuroSDR and/or UN-GGIM Europe
- Done by converting the FELA framework into a series of questions •
- •
- Each FELA strategic pathway question set would allow for a mix of quantitative and quantifications to be collected Questions were created based on insights provided through the vevelopment of the FELA, as well as the specific context and discussions during the various EG-LAN deebigs Survey included both closed and pen-ended questions •

Closed-ended greating provided multiple choice answer option, therefore a set of answers was offered (Whilst this might be considered a constraint, it was felt the benefits of enabling comparison between countries outweighed the prescriptive nature of the responses provided)

Open-ended questions provided for more in-depth insights at a country-specific level to be provided





kadaster





SP7: Partnerships

- ... with other agencies and sister organisations
- ... with universities
- ... with industry
- ... with Member States through UN-GGIM and EG LAM

SP8: Capacity and Education

... ensure the next generation of professionals and practitioners ... Co-Chaired UN-GGIM and Co-Chaired EG-LAM ... secondment to the UN-GGIM Secretariat

SP9: Communication and Engagement

- ... with ministers, policy- and decision-makers
- ... with the public and other stakeholders

12

... through translation of key messages and documents