



11–15 SEPTEMBER 2022 Warsaw, Poland



Application of the 3D cadastre in modern rural and urban development















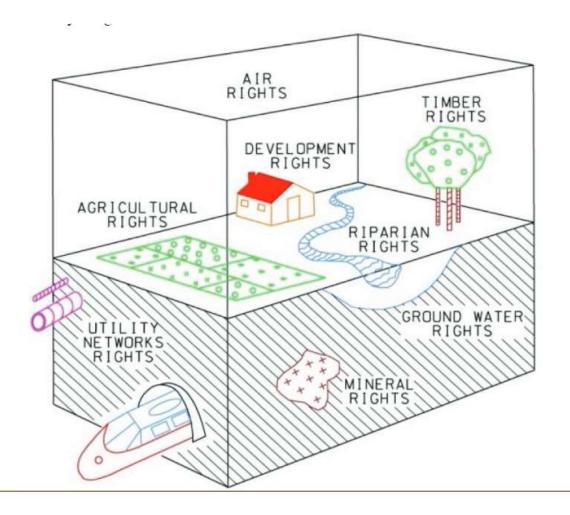


11-15 SEPTEMBER 2022 Warsaw, Poland

Volunteering for the future – Geospatial excellence for a better living

Historical view

• The problem of the multidimensional cadastre used in various aspects of life was discussed for the first time in 2001 in Delf (the Netherlands) as part of a scientific conference organized there, and since then there has been a further development of this topic.













XXVII FIG CONGRESS 11–15 SEPTEMBER 2022 Warsaw, Poland

Volunteering for the future – Geospatial excellence for a better living

Multidimensional cadastre in Poland

- Growing public awareness and the grownig importance of property
- Rapid urban development plot >> cadastre >> spatial data infrastructure >> plot administration system >> plot management >> urban development
- The changing model of the cadastre multitasking and multidimensionality












11-15 SEPTEMBER 2022 Warsaw, Poland

Volunteering for the future – Geospatial excellence for a better living

Fantasy or necessity?

The extent of a 3D object

















11–15 SEPTEMBER 2022 Warsaw, Poland

Volunteering for the future – Geospatial excellence for a better living

Research metodology- the course of the research process

Task- Phase I	Process- Phase II
Formulating the problem	Data research of the City of Krakow - quantitative research - the results of the research are studies on environmental protection and interoperability within the functioning cadastre - the effect of the data
Defining the study design	
Designing methods and forms of data collection	
Secondary sources analysis	evaluation system
Specifying the purpose and scope of the study	Field interview - qualitative research - the result of research on changes in the registration of buildings and premises, development of a cadastre assessment model, presentation of the multi-dimensional cadastre applications
Putting research hypotheses	
Development of the work methodology	
Collection of data	
Data analysis and interpretation	













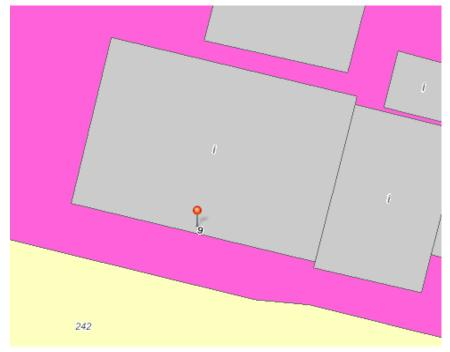
11-15 SEPTEMBER 2022 Warsaw, Poland

Volunteering for the future – Geospatial excellence for a better living

Research methodology- phase II

ul. Kawiory so-called chocolate



















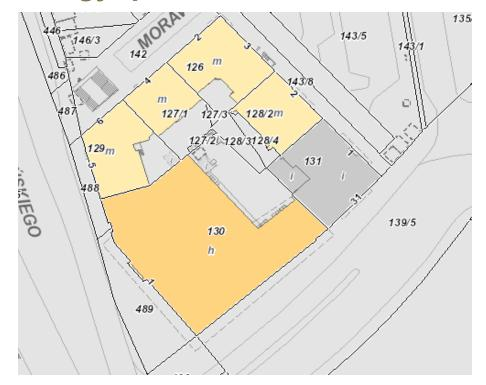
11–15 SEPTEMBER 2022 Warsaw, Poland

Volunteering for the future – Geospatial excellence for a better living

Research methodology- phase II

ul. Krasińskiego, Jubilat

















11–15 SEPTEMBER 2022 Warsaw, Poland

Volunteering for the future – Geospatial excellence for a better living

Research methodology- phase II

ul. Krowoderskich Zuchów

















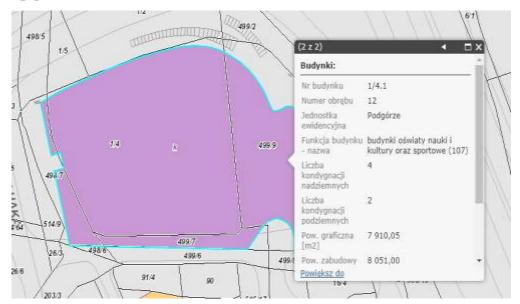
11-15 SEPTEMBER 2022 Warsaw, Poland

Volunteering for the future -Geospatial excellence for a better living

Research methodology- phase II

ul. Konopnickiej Centrum Kongresowe



















11-15 SEPTEMBER 2022 Warsaw, Poland

Volunteering for the future – Geospatial excellence for a better living

Research methodology- phase II



ul. Bratysławska 2, Hotel Aspel











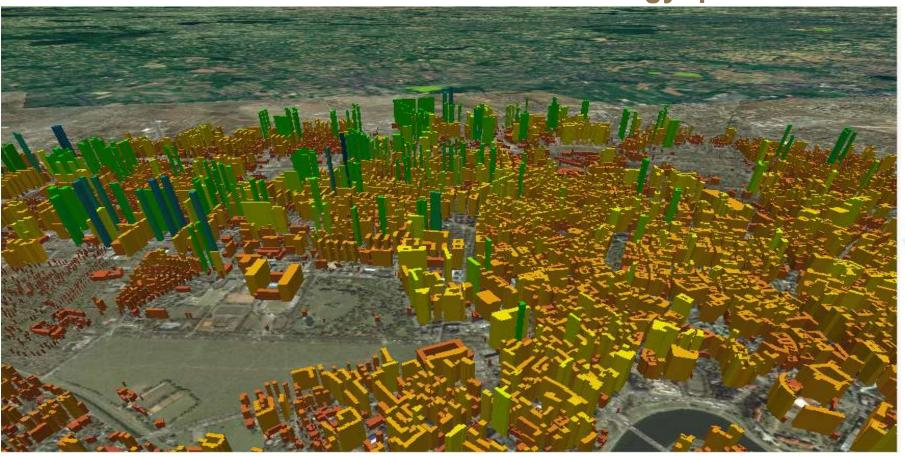


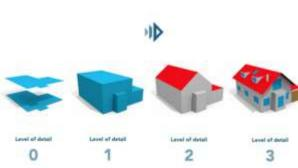


11-15 SEPTEMBER 2022 Warsaw, Poland

Volunteering for the future -Geospatial excellence for a better living

Research methodology- phase II















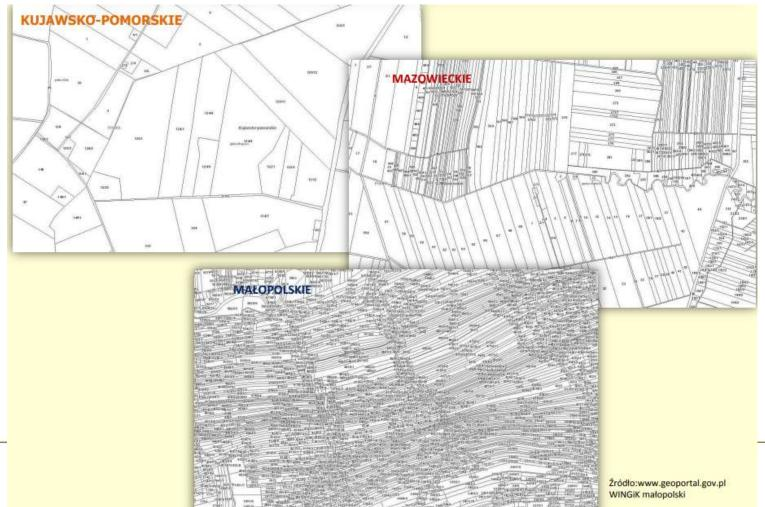




11–15 SEPTEMBER 2022 Warsaw, Poland

Volunteering for the future – Geospatial excellence for a better living

Rural space
















11–15 SEPTEMBER 2022 Warsaw, Poland

Volunteering for the future – Geospatial excellence for a better living

Cadastre and land boundaries











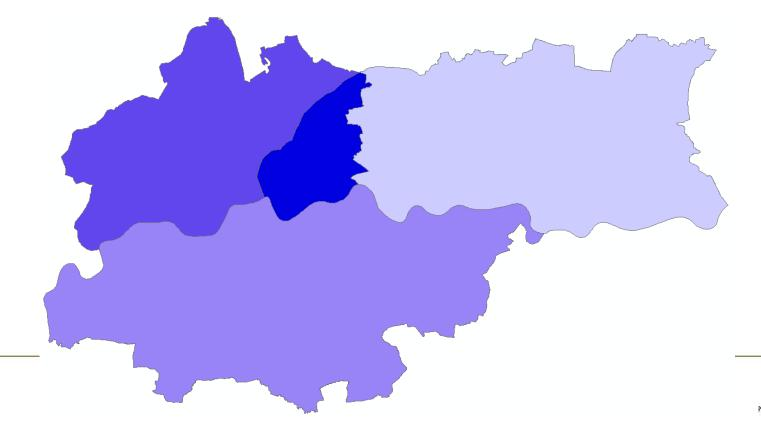


11-15 SEPTEMBER 2022 Warsaw, Poland

Volunteering for the future – Geospatial excellence for a better living

Result

In the Polish cadastre, there are possibilities and substantive justtification for the introduction of multi-dimensional cadastre solutions of the databases in the context of real estate management















11–15 SEPTEMBER 2022 Warsaw, Poland

Volunteering for the future – Geospatial excellence for a better living

Thank you for your attention;)















11–15 SEPTEMBER 2022 Warsaw, Poland

Volunteering for the future – Geospatial excellence for a better living

Questions

• If you have questions, write them to the email:

szczepan.budkowski@urk.edu.pl









