The Social Tenure Domain Model

Christiaan Lemmen Verona, Italy September 12th 2008

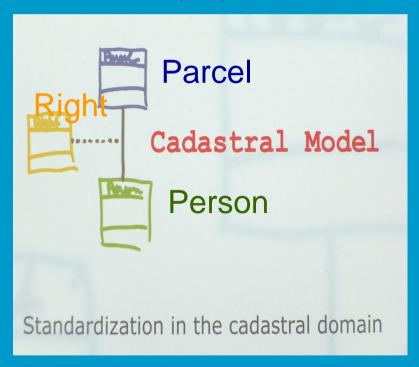


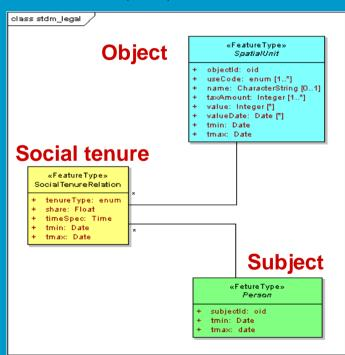




The Social Tenure Domain Model

Person Social Tenure Relationship Spatial Unit











Range of 'Person' - Types

- Group with non-defined membership
- Group
- Group of groups
- Natural Person
- Company
- Municipality
- Co-operatives
- Married couple
- Ministry
- Etc << can be extended







Social Tenure (Relation) - Continuum

- Ownership
- Apartment Right
- Co-operations
- Occupation
- Tenancy
- Possession
- Miri Milk Waqf
- Restriction Types
- State Property
- Etc << can be extended

- Non-formal and informal rights
- Customary Types
- Indigenous Rights
- Tenancy
- Possession
- (Certificate of) Comfort
- Disagreement
- Overlap
- Uncontrolled Privatisation
- Conflict situations
- Etc << can be extended







(Social) Credit – 'Continuum'

- Micro Credit
- Group Loan
- Individual Loan
- Loan on a Constructed Residence
- Mortgage
- Etc << can be extended
- Risks: people cannot pay!







Spatial Units

- Parcel
- Apartment
- Building
- Etc << can be extended

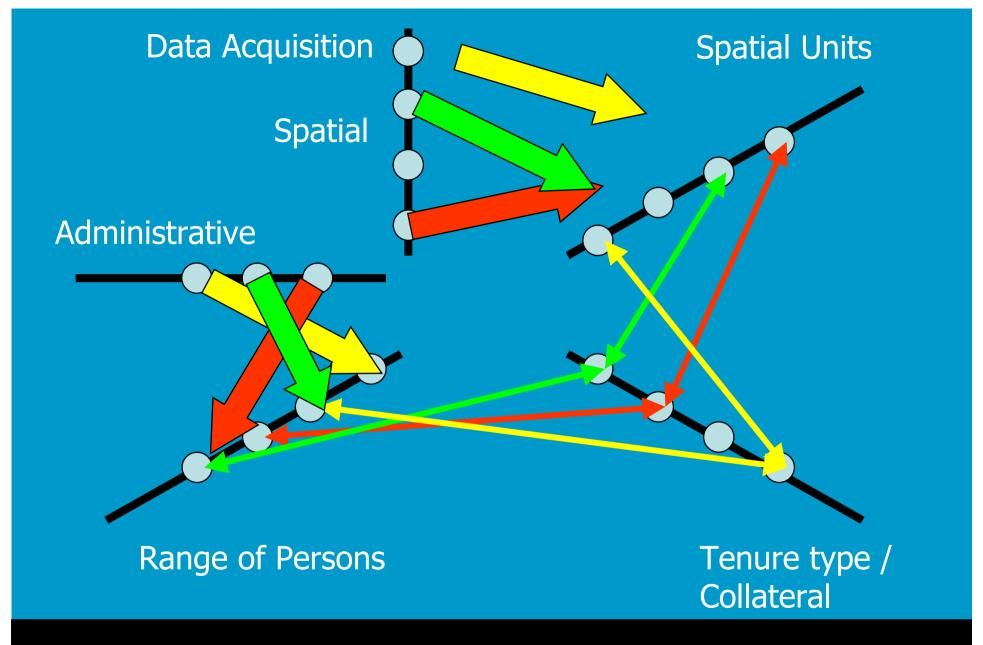
- One Point inside polygon
- One point street axes
- Set of Lines
- Polygon (low accuracy)
- Polygon (high accuracy)
- 3D Volume
- Etc << can be extended

Quality labels





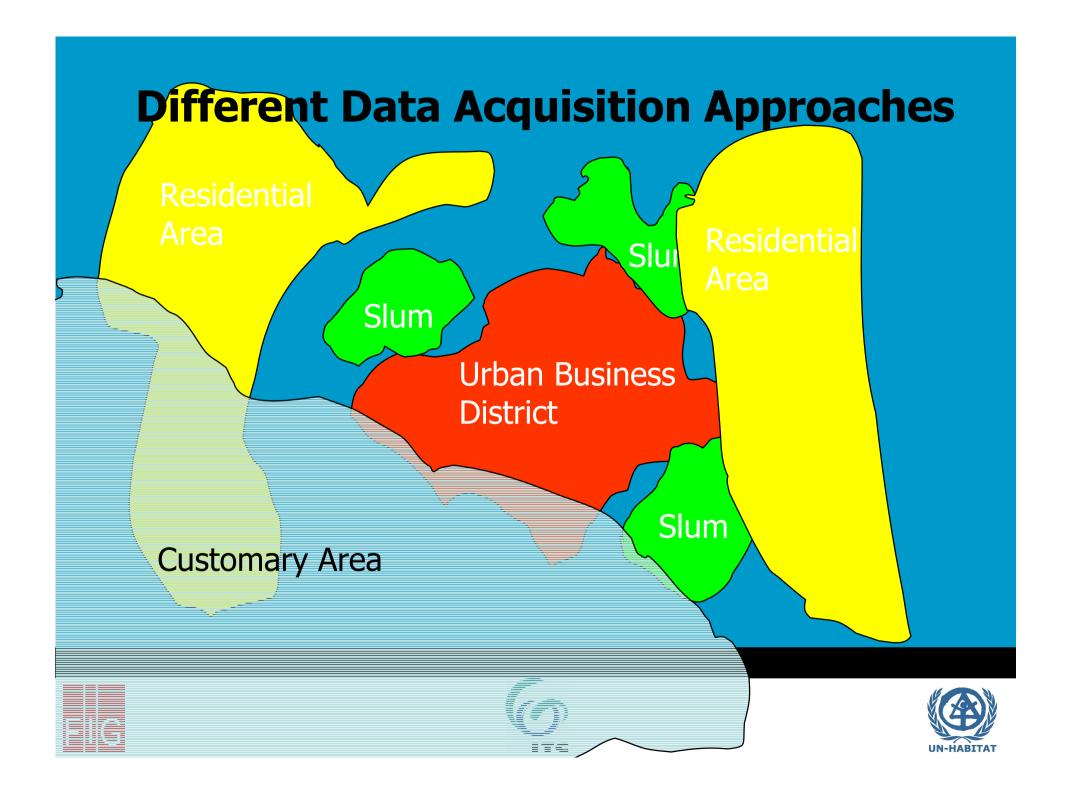












Recognition

- UN Habitat
- Worldbank
- FIG
- Many systems proved not to work in practise
- Simple solutions are required
- Prototype based on ILWIS and PostgreSQL with UN Habitat
- Scalability will be there later, the basic software can manage a lot of data







Fieldwork in Ethiopia































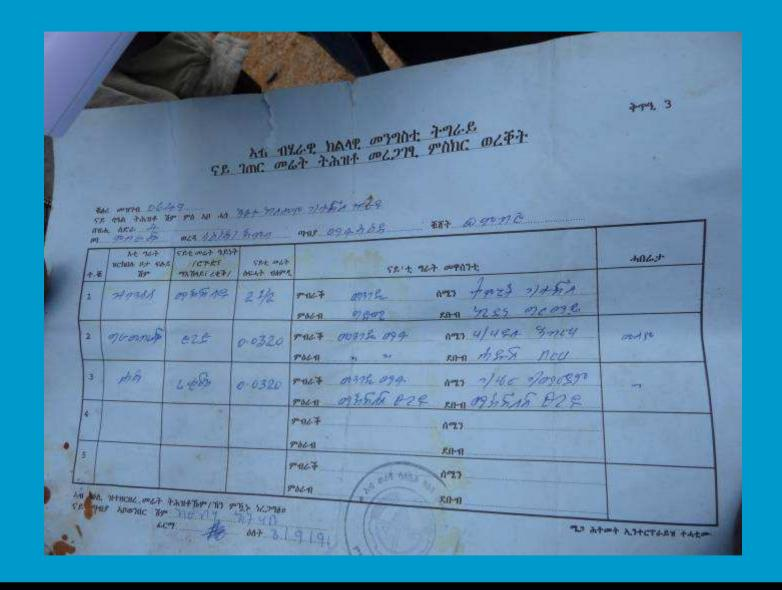





















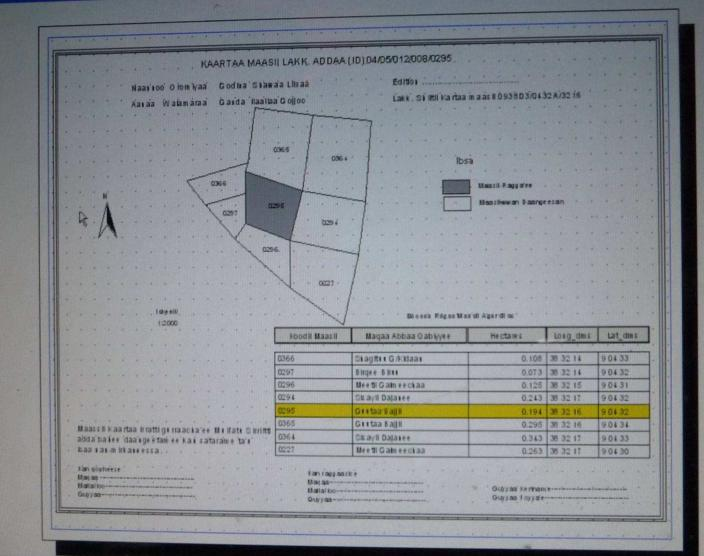








2.TIF



Experiences

- People can read the images easily
- It is easy to get lost: GPS for orientation is a requirement – to be investigated
- In some area's boundaries are flexible
- Photo's as evidence
- Admin checks cost relatively a lot of time







Functionality

- Generate images for field work
- Generate forms for field work
- Scan images
- Vectorise
- Overlapping claims
- Overlapping tenure
- Link spatial and admin
- Holdings groups of Parcels
- History
- Process not modelled
- Source documents
- Data collectors







Status

- Conceptual Design
- Functional Design
- Technical Design
- Reviews to be provided
- Programming and testing







Thank you









