Education in Land Management in southern Africa

The Namibian experience

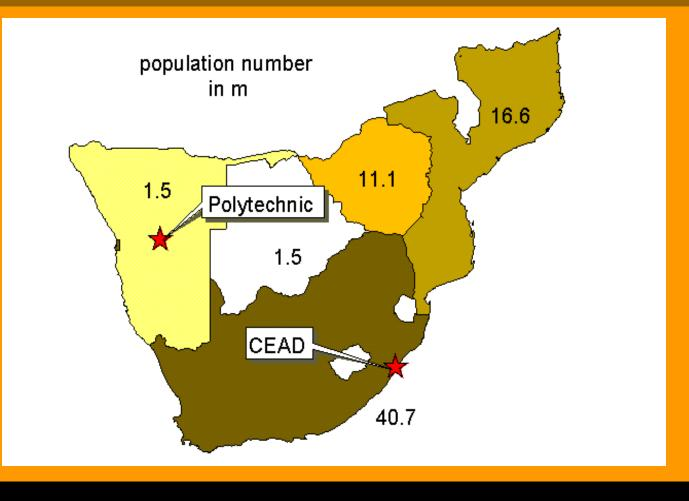
The need for Land Management Education

- Access to land is a central social and political issue in southern Africa
- The recent democratisation in Namibia and RSA and in other southern African countries has resulted in new constitutional provisions, new laws and new policies on land
- Consequently land managing institutions face an immense task to implement land reform. At the same time the new democracies in southern Africa lack a good cadre in Land Management

Land Management defined

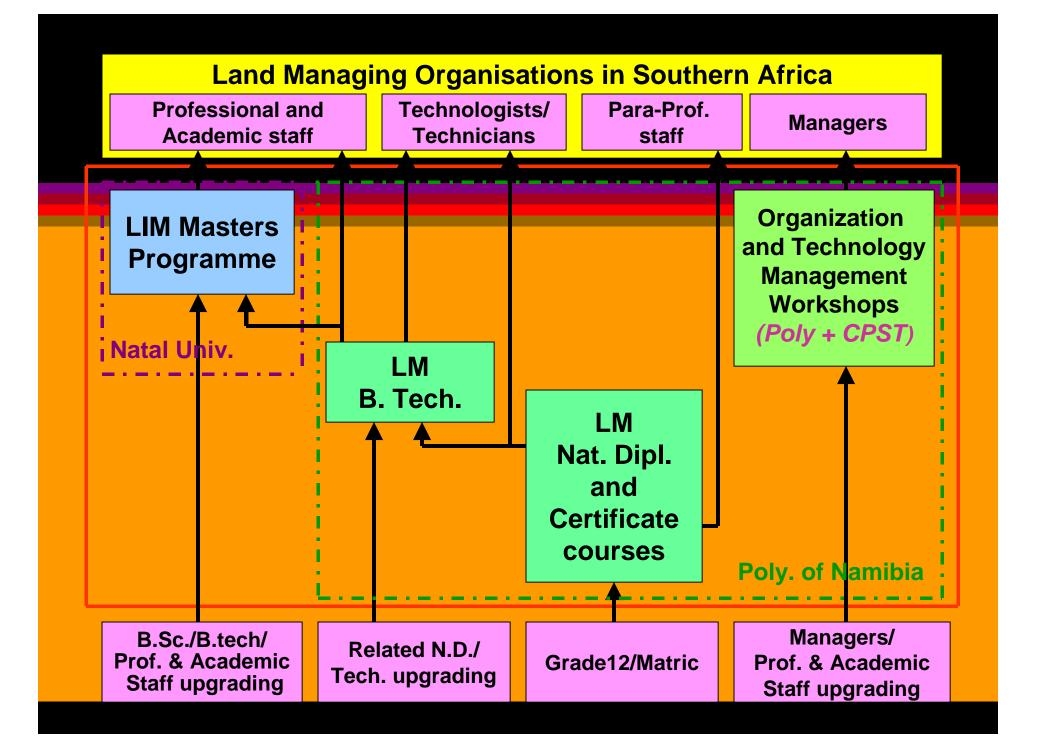
- A system of planning and management methods and techniques
- That aims to integrate ecological with social, economic and legal principles in the management of land for urban and rural development purposes to meet changing human needs
- While simultaneously ensuring the long-term productive potential of natural resources and the maintenance of their environmental and cultural functions

Land Management Education catchment's area

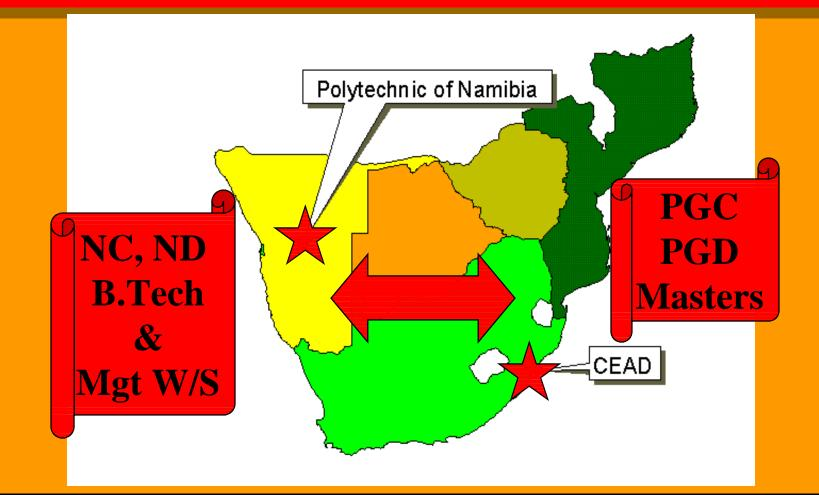


Land Management Education

A Model



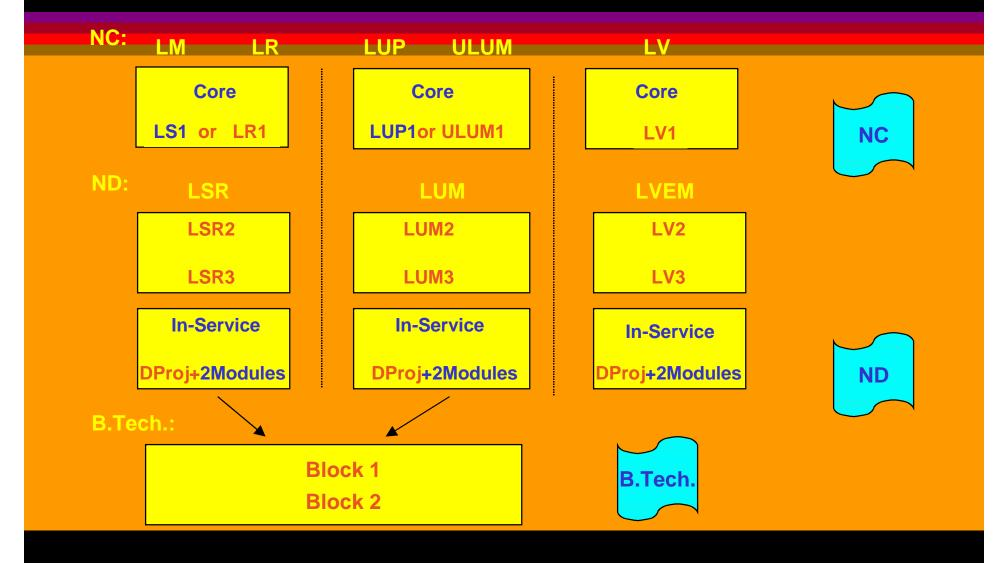
Training & Education in Land Management




At the Polytechnic of Namibia

Department of Land Management

The Land Management Programme




National Certificates Land Management



Land Use Planning 1995

- Land Measuring 1997
- Land Valuation 2000
- Urban Land Use Mgt 2001/revised 2003
- Land Registration 2003

National Diplomas/B.Tech Land Management



- ND Land Use Management 2004
- ND Land Surveying and Registration 2004
- ND Land Valuation and Estate Management 2004?

B.Tech. In Land Management 2004

Core Module Land Management

- Statistics, Maths, Economics, Communication, Computer skills
- Land Use Planning, Valuation, Survey & Mapping and GIS
- Land Tenure, Registration, EIA and Ecology

NC in Land Measuring

NC in Land Use Planning

NC in Land Valuation

NC in Urban Land Use Management

NC in Land Registration

- Core Modules + 1 semester
- LR 9: Global trends, land tenure and Namibian land laws
- LR10: Formal land registration systems in Namibia
- I LR11: Flexible land tenure and generic registration systems
- I LR12: Conflict resolution, property markets and organizations
- I LR13: Land information systems; requirement analysis and development
- LR14: Land information systems; data collection, maintenance, analysis and visualization

ND in Land Surveying and Registration

2 taught Semesters + 1 In-Service training Semester and 1 Final Assignment Semester

ND in Land Use Management

2 taught Semesters + 1 In-Service training Semester and 1 Final Assignment Semester

B.Tech. In Land Management

BT block 1

- **§** Land policies and institutions
- § Economic and social land issues
- § Geoinformatics (for LUM ND's) or Spatial and environmental planning and management (for LSR ND's)
- § Land administration
- § General management

§ BT block 2

- § Optimisation of the integrated Land Management process
- § Research skills
- § Research project (12 weeks)

Polytechnic NC/ND clients till 2001

- Lands Namibia, Botswana
- Agriculture Botswana
- Municipalities
 - Nam, Zam, Zim
- Land Affairs & Agriculture Eastern Cape, Mpumalanga



Achievements at Polytechnic of Namibia

- Department of Land Management established in 1999; 10 staff in 2002
- I 1 ND & 4 NC courses institutionalized
- 128 students trained on NC since 1995,
 22 students followed advanced courses
- Approx. 90 students follow NC & ND courses in 2001 (15 from RSA); 100 in 2002
- I 11 students followed the ND course in 2000 and 17 in 2001 (9 from RSA)

At the MLRR

Organisation and Technology Management Update

Management Workshops



 14 one to two week management and technology upgrade workshops

• 70 managers to be trained

•Workshops focus on action plans


Management Workshops

- WS1: Policy making and strategic planning (2 w)
- WS2: Organizational effectiveness (2 w)
- I WS3: Managerial effectiveness (1 w)
- WS4: Financial management (1 w)
- WS5,7,9,11: General management for different Directorates (1 w)
- WS6,8,10,12: Technology update for different Directorates (1 w)
- WS13: Optimization of org. processes (1 w)
- WS14: Wrap-up (1 w)
- Professional Coaching on implementation of action plans

At the University of Natal



Land Information Management NU



- PG Certificate
 - 2002
- PG Diploma
 - *2002*
- Master's Degree
 - 2002

IT-2 LIM Programme

STRUCTURE OF THE PROGRAMME

	Semester	Component	Credits	overall credits
Advanced Post- graduate Certificate	S1	Course-work	64	64
Advanced Post- graduate Diploma	S1	Course-work	64	128
	S2	Internship or Assignment (IFA)	64	
Masters	S1	Course-work	64	128
	S 2	Dissertation	64	

IT-2 LIM Programme

ADVANCED POST-GRADUATE CERTIFICATE

16 modules (64 credits, 640 NSH or 80 working days)

1- PRA

- 2- Accounting & Budgeting
- 3- Computer Skill (incl. MS-Project)
- 4- Mathematics & Statistics
- **5- Land Economics**
- 6- Land Use Planning Policy
- 7- Land Valuation
- 8- Surveying & Mapping (incl. GPS)
- 9- Resettlement & Farm Planning
- 10- GIS
- 11- Land Survey for Land (Deed) Registration
- 12- Land Reform in Southern Africa
- 13- Land Admin Institutions and Land Legislation
- 14- Land Adjudication & Land Dispute Resolution
- **15- Urban Planning**
- 16- EIA

(The contents of these modules will satisfy the requirements of a post-graduate level)

A mechanism

The INSHURD-TELMSA 2 Institutional Support Project

IT-2 Framework



Institutional Support

I Training & Education

Land Management

Southern Africa


IT-2 Historical Review

1994-6 Ibis Lands Project
1996-2000 INSHURD Phase 1
1999-2002 TELMSA Phase 1
2001-2004 INSHURD/TELMSA 2 (IT-2)

IT-2 Objectives

- Institutionalize a seamless education program in Land Management in southern Africa
- Enhance facilities at Poly/CEAD/MLRR
- I Training Poly/MLRR/CEAD staff abroad (PM/M.Sc. at ITC/HIS and MBA at MSM)
- Research program in Land Management
- South-to-South fellowships

IT-2 clients and partners



 Land Managing institutions in southern Africa

Training suppliers (international & regional)

IT-2 training partners





UN-CEAD RSA

IHS NL

MSM NL (with CPST/UNAM Namibia)