Cadastral GIS An example from Bolivia

Pretoria
November 7, 2002
Christiaan Lemmen








Foto: Edgar Dueri









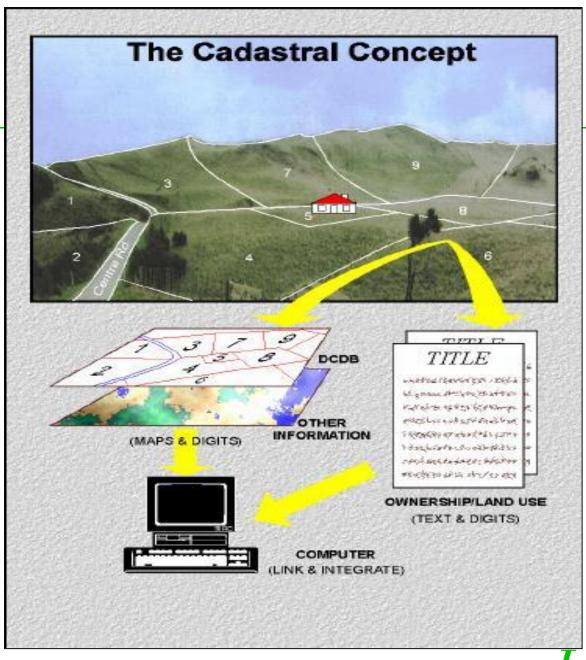
Foto: Eric Lawrie




If one buys a piece of land from someone else, how can this person be sure the other one is the real owner of all land involved? If one buys a piece of land how can he or she be sure this land is not included in a TCO (Tierras Comunitarias de Origen) area? Or in a communidad? If one wants to invest in new buildings or in agricultural development and wants to establish mortgage, how can the bank be sure that the person requesting the mortgage holds the ownership on the complete land? If one buys a piece of land how can he or she be sure this specific piece of land is 'free' of mortgage?

Chuquisaca Project, Bolivia

- 5.1 million ha
- Data collection, data 'cleaning'
- Design of a maintenance proces
- Database and application




Information to the Public




Aerial Photographs




Data Collection: Field Office



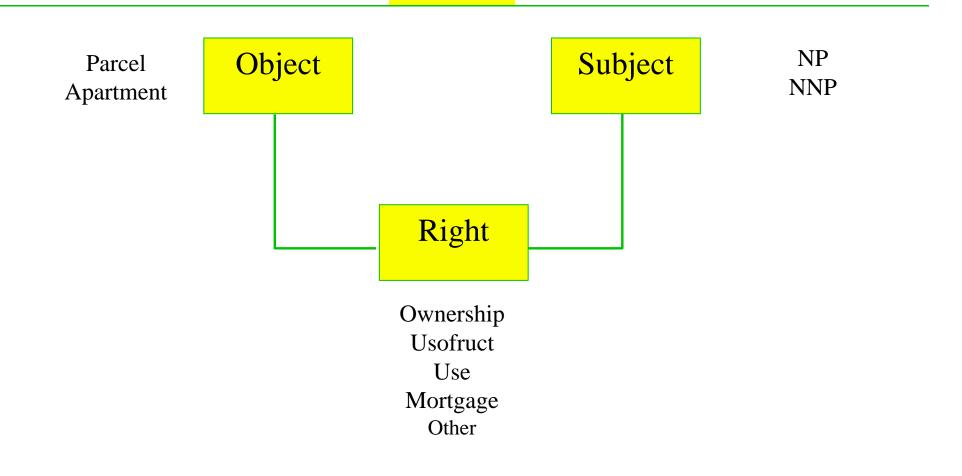






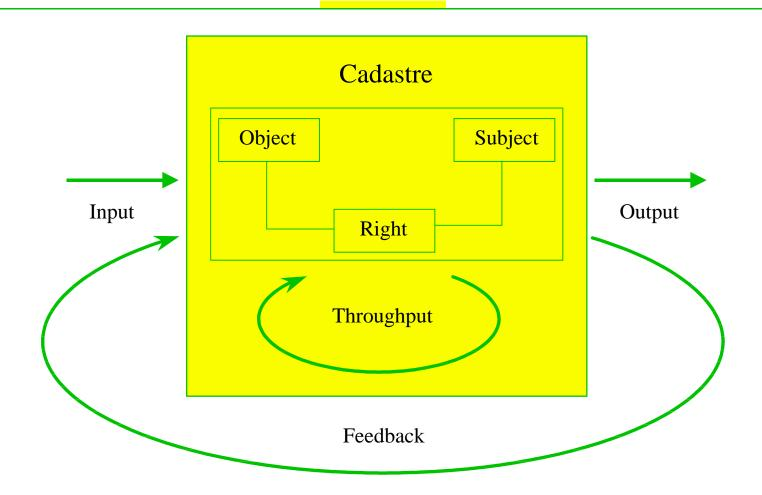


Data Model

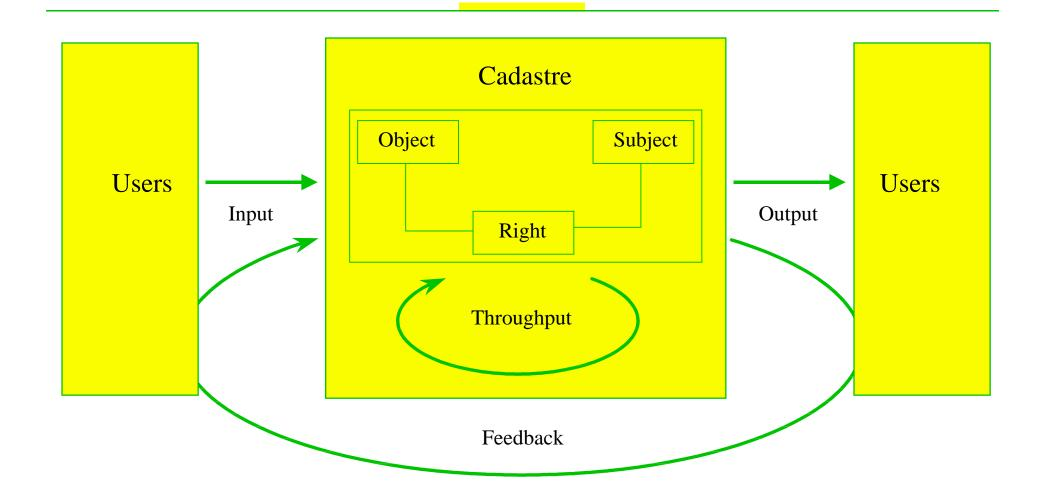


Informal Rights

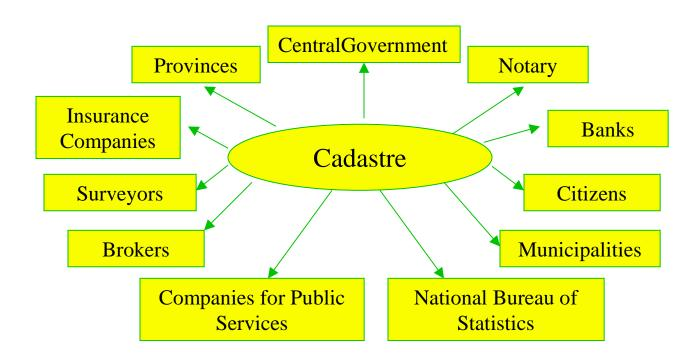
Model of Maintenance



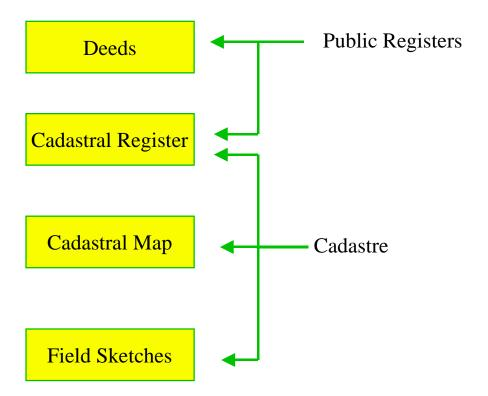
Model of Maintenance



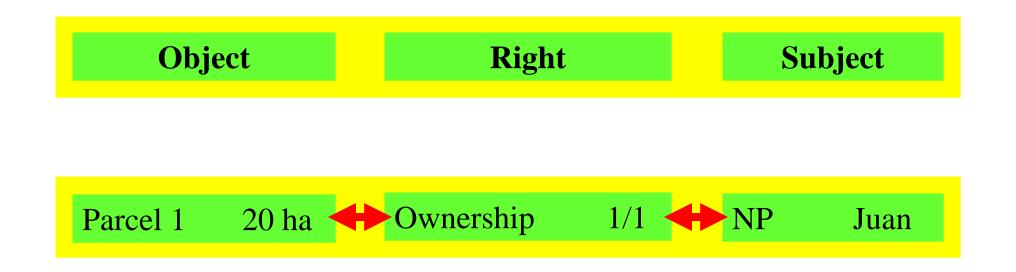
Users



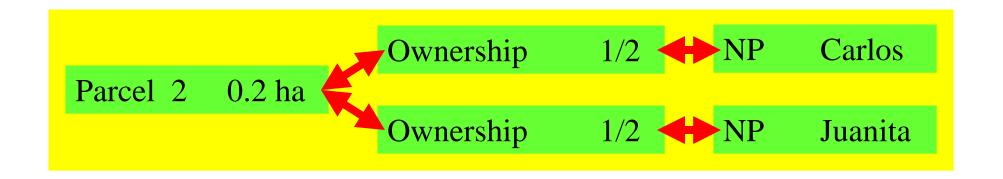
Basic Components

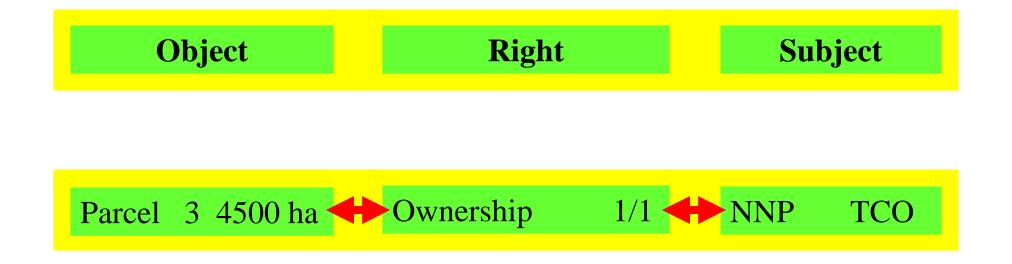




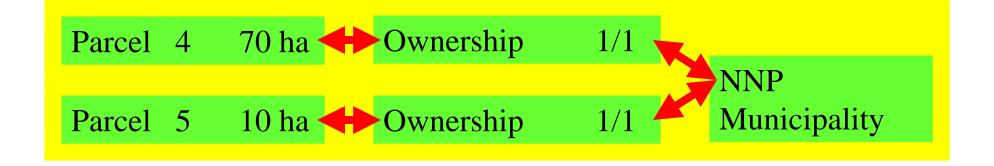




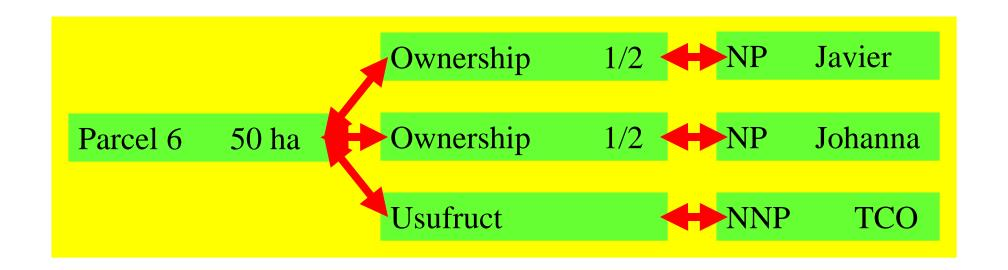


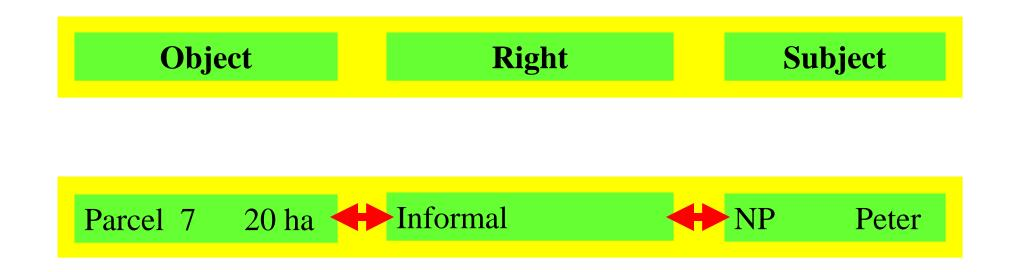














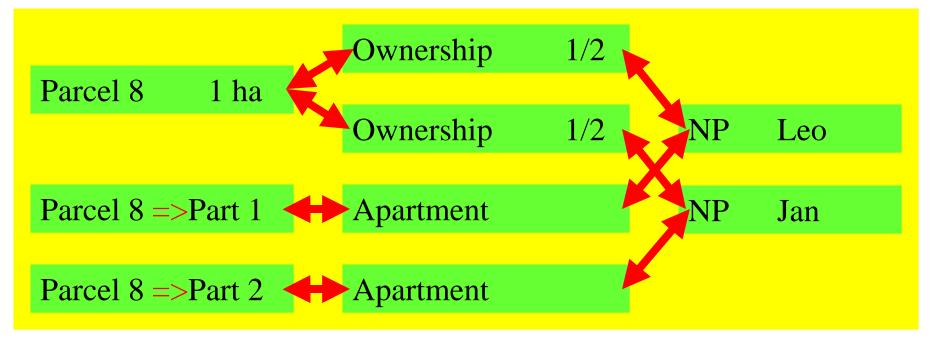
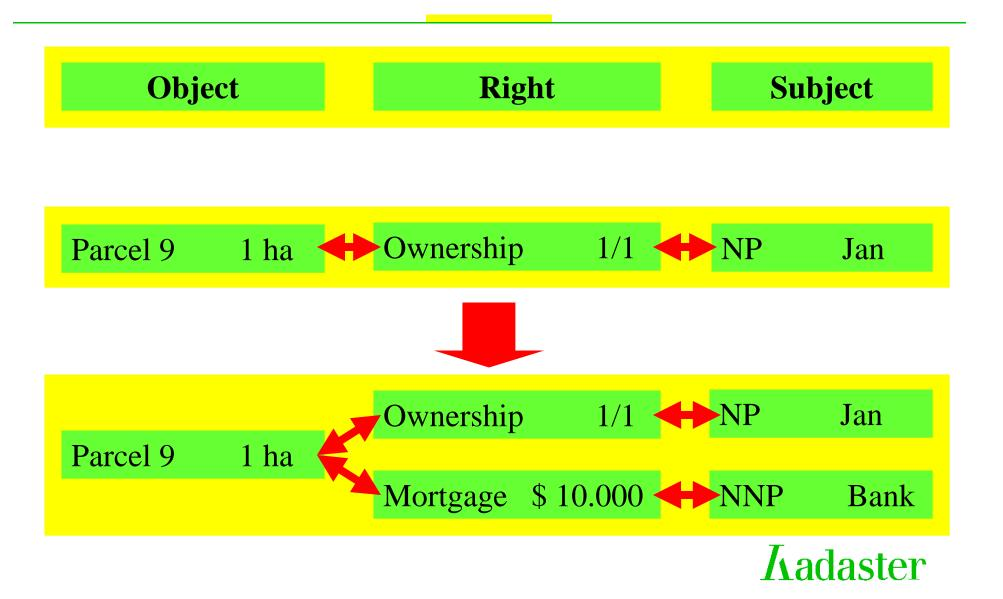




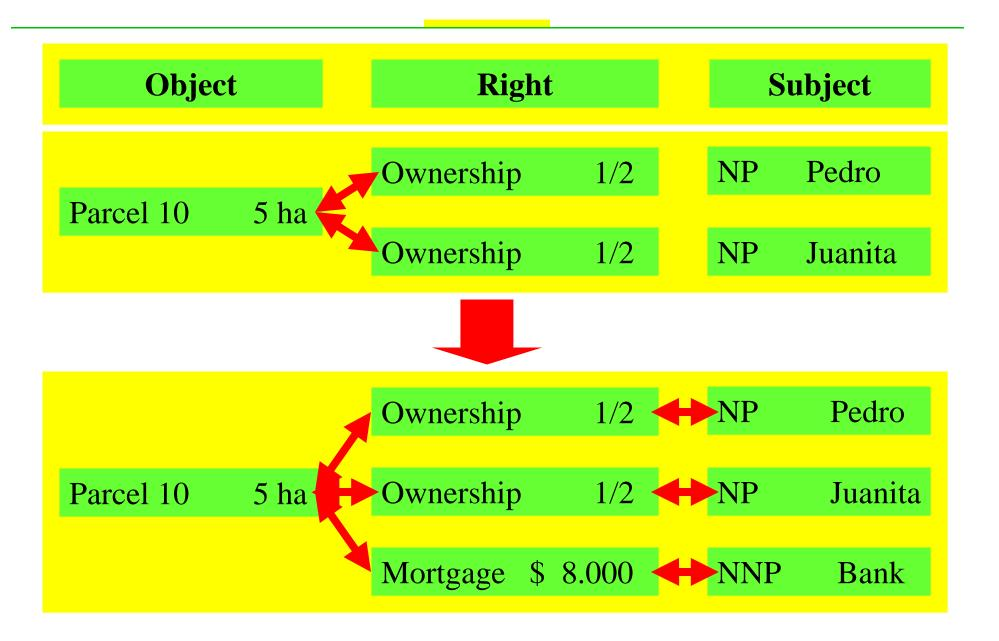
Foto: Raul Guarachi



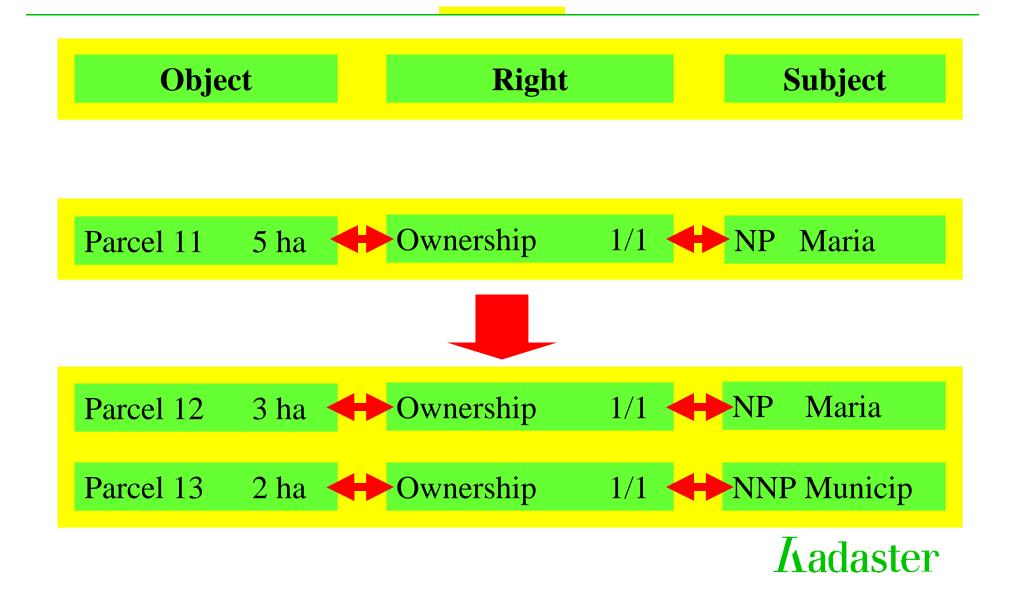
Transaction: Establishment of Mortgage



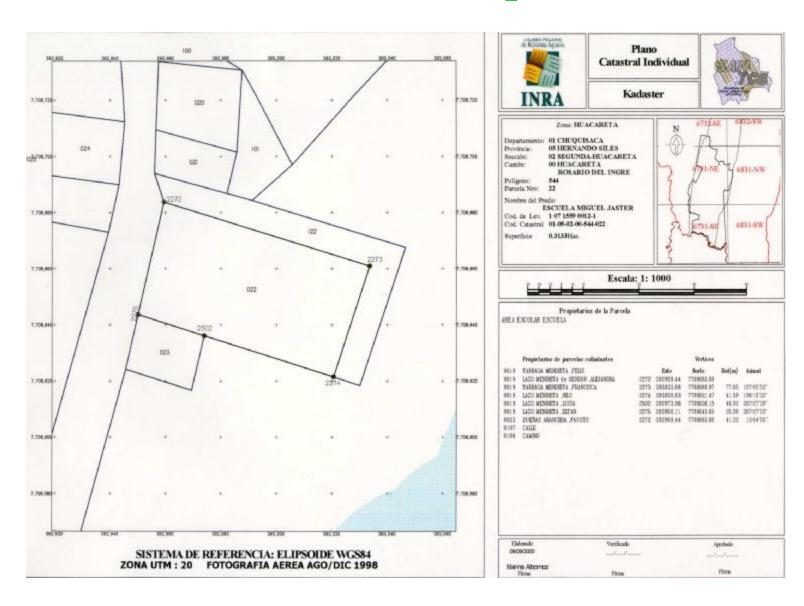
Transacción: Constitución de Hipoteca

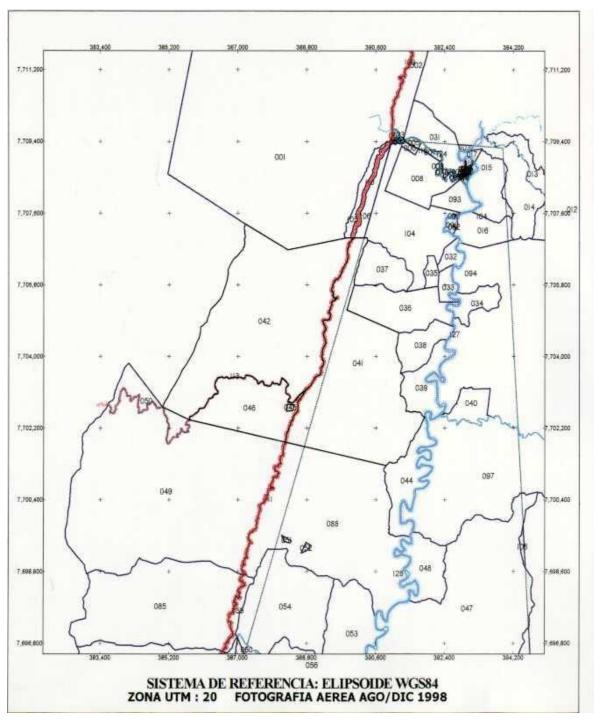


Transaction: Division



Cadastral Map







Plano General de Predio

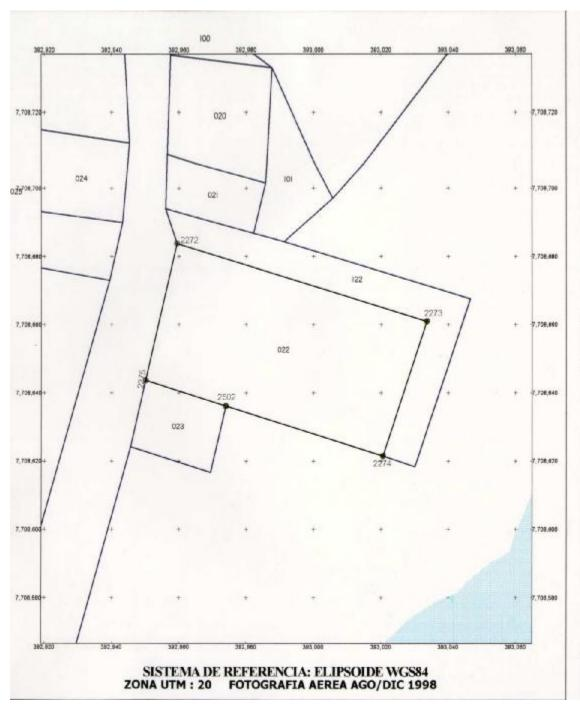


Kadaster



Escala: 1: 90000

| Elaborado 09/09/2000 | Verificado | Aprobado | | |
|--------------------------|------------|----------|--|--|
| Marina Albornoz Parra | Firms | Firm | | |



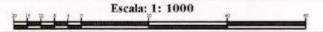


Plano Catastral Individual



Kadaster

| | Zong: HUACARETA | N 6732-SE 6832-SW |
|--|---|-------------------|
| Departamento: Provincia: Sección: Cantón: | 01 CHUQUISACA 05 HERNANDO SILES 02 SEGUNDA-HUACARETA 00 HUACARETA ROSARIO DEL INGRE | 1 1-NE 4 6831-NW |
| Poligono: Parcela Nro: | 544 22 | 1 1 1 |
| Cod. de Lev. Cod. Catastral | ESCUELA MIGUEL JASTER 1 07 1559 0012-1 01-05-02-00-544-022 | 6831-SW |
| Superficie | 0.3153Ная. | f many |



Propietarios de la Parcela AREA ESCOLAR ESCUELA

Ekborado

08/09/2000

Marina Albornoz

| | Propietarios de parcelas colludantes | | | Vértices | | |
|--|---|--|--|---|---|---|
| 0819 0819 0819 0819 0819 0819 0823 0:07 | TARRAGA MENDIETA FELIK LAZO MENDIETA DE RENDON JALEANDRA TARRAGA MENDIETA FRANCISCA LAZO MENDIETA JUISA LAZO MENDIETA LUISA LAZO MENDIETA LUISA DIUENAS ARANCIETA FAUSTO CALLE CAMERO | 22772 22773 22774 25502 22775 22772 | Este 392959.44 393033.66 393020.63 392973.96 392950.11 392959.44 | Norte 7708683.80 7708680.97 7708621.47 7708636.15 7708643.65 7708683.80 | 77.65 41.59 48.92 25.00 41.22 | Azimul 107-06/52* 198-15/22* 287-27/39* 287-27/23* 13-04/55* |
| | | | | | | |


Aprobado

--/--/----

Firms

Verificado

adadon



Platform

Oracle 8i (Oracle)

GeoMedia
Professional
(Intergraph)

Visual Basic (Microsoft)

Windows 2000 (Microsoft)

Industrial Standards

Kadaster

SAC (Automated Cadastral System)

- Urban and rural cadastre
- Transparent
- Simple structure
- First System to maintain cadastral data in Bolivia

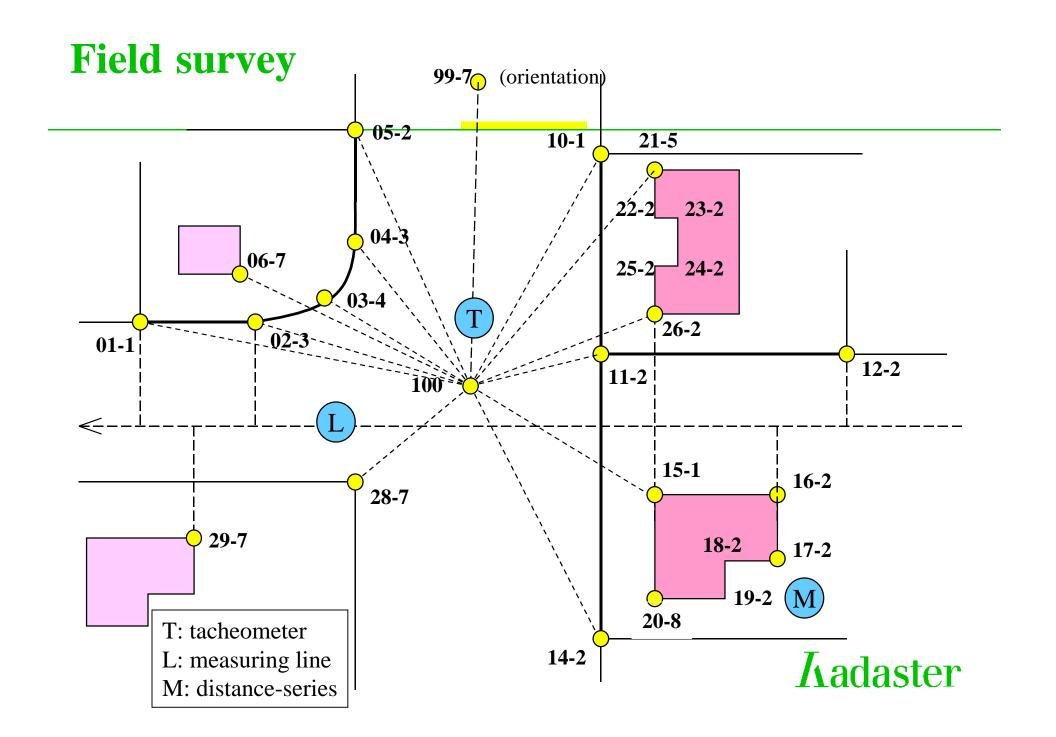
Funcionality of the SAC

- Cadastral maintenance (object, subject, right)
- Information supply
- Geometric data and topology
- Parcel identifiers + area calculation
- Cadastral certificate
- Application at national level
- Data security, authorisation
- Data conversion from other projects

Kadaster

Processes

- Alfa-numerical maintenance
- Graphical maintenance, surveying
- Information supply
- Quality improvement
- Management analyses
- Notification



Remarks

- It's very easy to make a cadastral infrastructure very complex, it's very complex to make it easy
- Cadastre is there for it's users not the other way around...

Thank you

Kadaster