Promoting Problem Solving Skills

Prof. Stig Enemark




INT. CONGRESS ON GEOMATICS, SURVEYING ENGINEERING AND TOP-CART 2008 VALENCIA, SPAIN, 18 – 21 FEBRUARY 2008

The Enlightened Globe




Source: NASA/REUTHERS

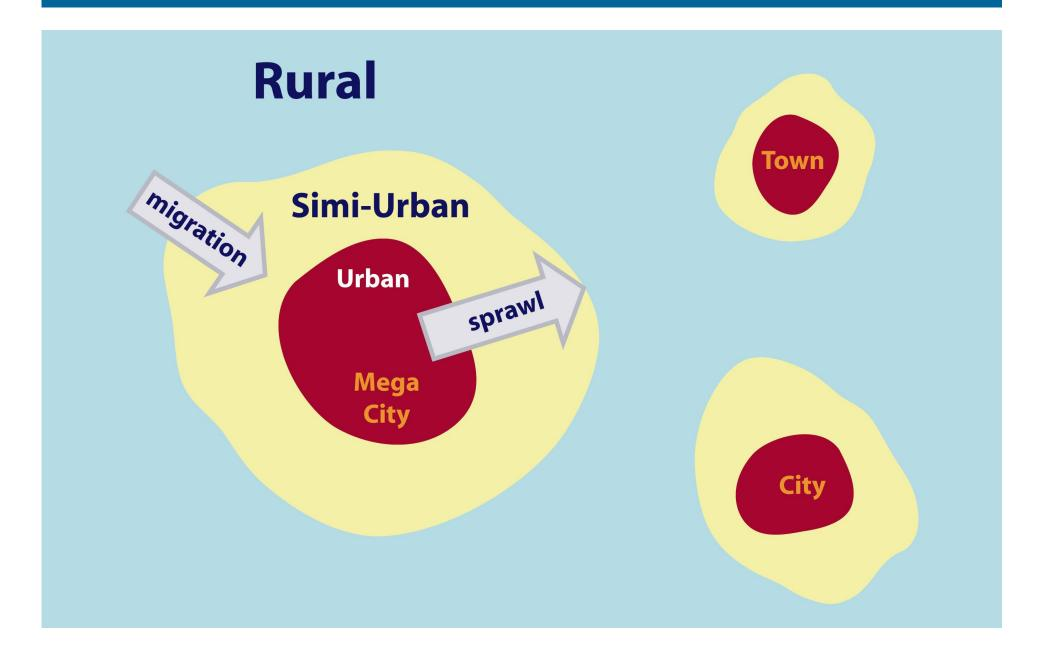
The Enlightened Globe



Endless Urban Sprawl



Urban-Rural Interrelationships




Informal settlement Cape Town 2001







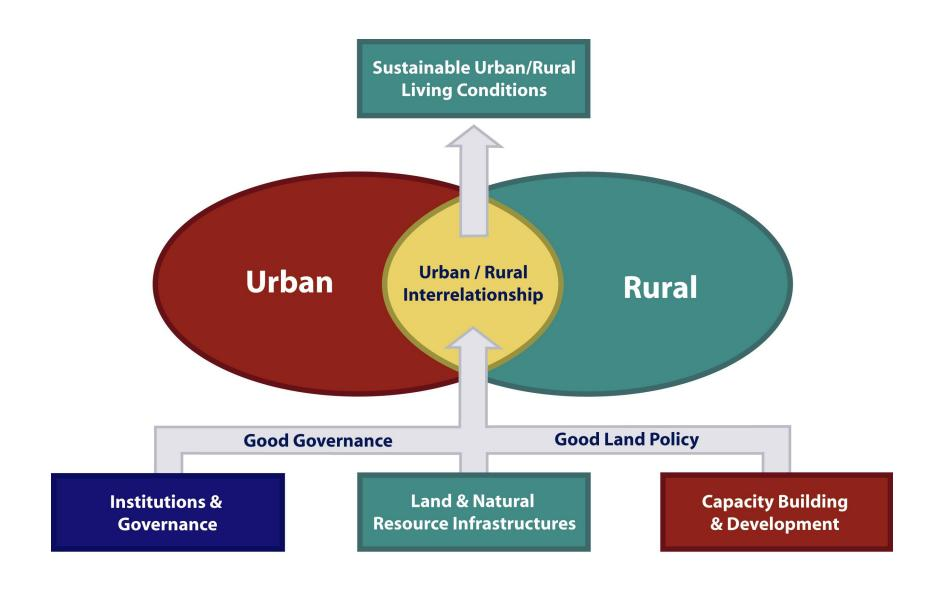
Urban population growth



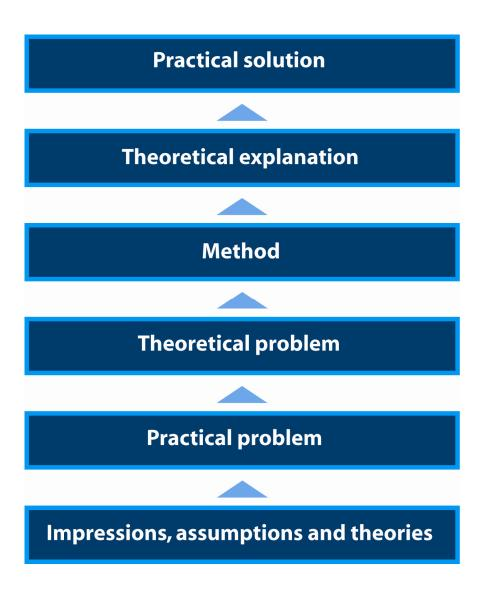
Total world population: 6.5 billion Total urban pupulation: 3.3 billion

Total slum dwellers: 1.1 billion (100 mill. to be improved by 2015)

The Urban-Rural Interrelationship



Problem Solving and Applied Science



International Trends in Surveying Education...

Management Skills - versus specialist skills

from traditional technical skills and push button technologies

to interpretation and management of data meeting the needs

of the clients

Project Organised Education - versus subject based

from traditional technical skills (knowing how)

add-on approach

to management and problem solving skills

(knowing why)

focus on "learning to learn"

...International Trends in Surveying Education

Virtual Academy - versus classroom lecture courses

from traditional on-campus activities

to a more open role of serving the profession

and the society

Lifelong Learning - versus vocational training

from learning for life

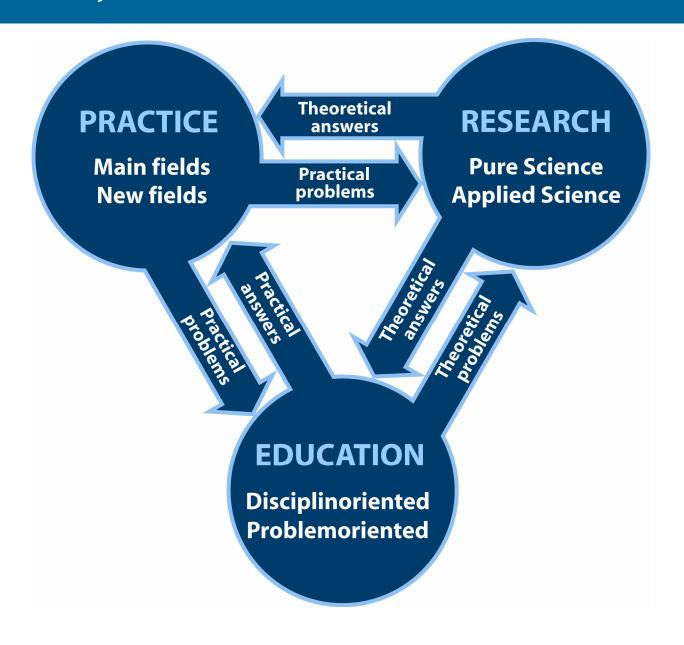
through university graduation

to lifelong learning

through CPD-strategies and distance

learning

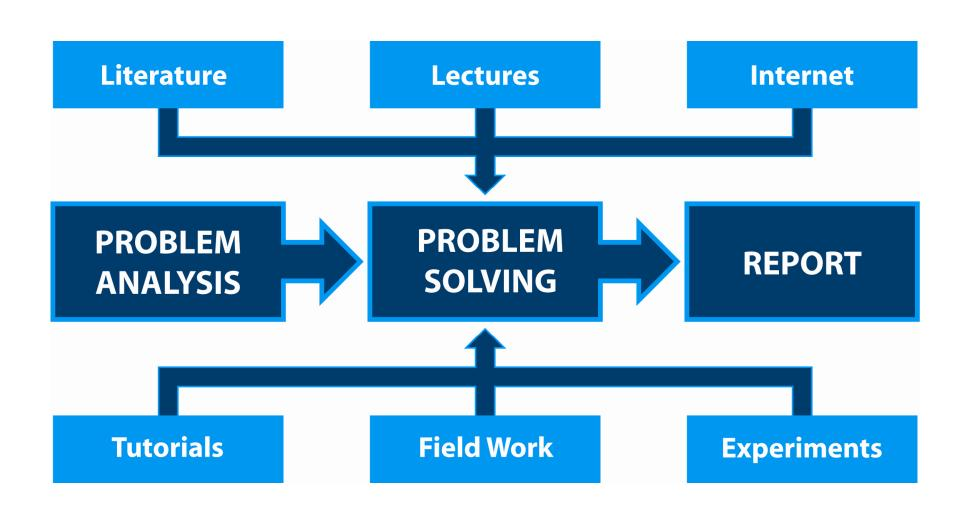
Education, Research and Professional Practice




PBL - Key Points

- Learning rather than teaching
- Problem-solving rather than text-book knowledge
- Project work rather than class-room lecturing
- Interdisciplinary approach rather than subjects
- Contextual understanding rather than by heart knowledge
- Applied Science rather than pure science
- Flexible concept rather than fixed course standards

Project-organised and Problem-based Learning



Project Work



Key Philosophy

Tell me and I will forget
Show me and I will remember
Involve me and I will understand
Step back and I will act

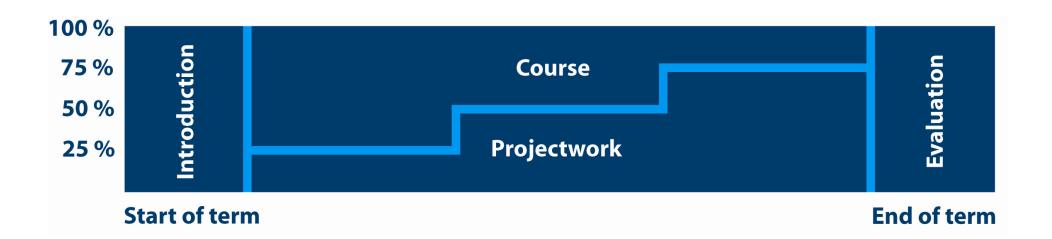
Chinese proverb

The Aalborg Curriculum

		10 th semester		
9	Internship - Inter	9 th semester		
Master Degree	Measurement Science	Spatial Information Management	Land Manamagent	8 th semester 7 th semester
	Cadastral Management			6 th semester
		5 th semester		
o o		4 th semester		
Bachelor Degree	Spatial Pla	3 rd semester		
chelor		2 nd semester		
Ba		1st semester		

Lecture Courses and Project Work

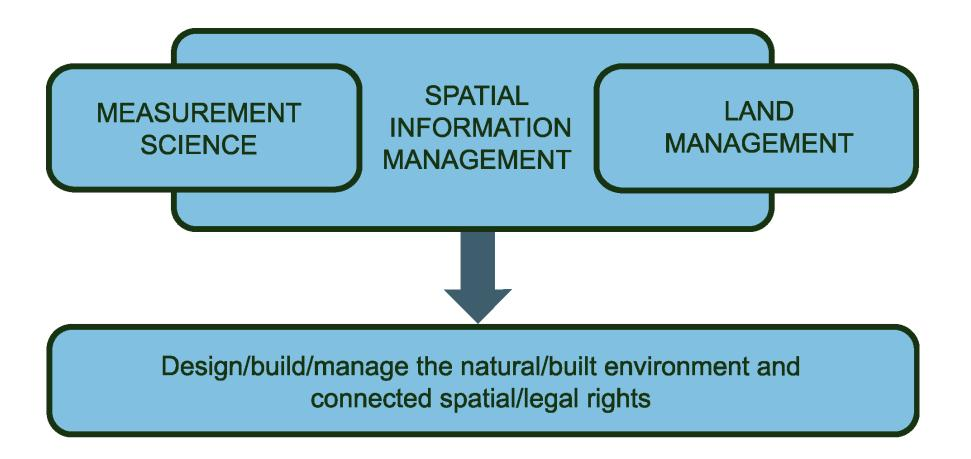
- 50 % project work work: a major assignment within a given subject-related framework determined for each semester.
- project related courses supporting the project work Evaluated as oral examinations based on the project report.
- 25 % mandatory courses relating to the overall academic profile of the curriculum. Evaluated through individual written or oral examinations.



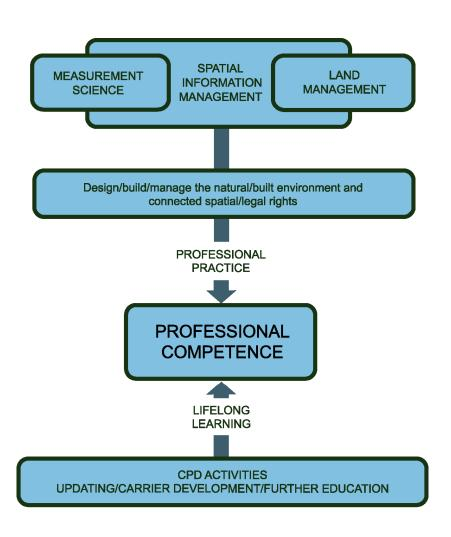
The Role of the Teacher

- A three-dimensional role:
 Lecturer (teacher), Supervisor (coach), Researcher (scientist)
- Focus on learning rather than teaching
- On-going renewal of lecture courses
- On-going and dynamic interaction between education, research and professional practice

The Educational Profile of the Future



The Professional Challenge



THE PROFESSIONAL COMPETANCE MODEL

Professional competence relates to the status as an expert.


This status cannot be achieved only through university graduation and it cannot be achieved solely through professional practice.

The idea of "learning for life" is replaced by the concept of lifelong learning.

All graduates must have access to the newest knowledge throughout their professional life.

E-Learning and innovative interaction between education, research and professional practice is essential in this regard

Enhancing Professional Competence http://www.fig.net/pub/CLGE-FIG-delft/report-1.htm



Summarising the Aalborg PBL Model

- Problem Based Learning
 - Based on real-life engineering problems
- Project Organised Education
 - Project work supported by lecture courses
- Group Work
 - Groups of four to six students
 - Supervised by the teachers
- Interdisciplinary Studies
 - Integration of theory and practice
 - Focus on Learning to Learn

M. Sc. - Chartered Surveyor Study Propgramme




New Curriculum September 2007

AALBORG

COPENHAGEN

	Final Thesis		Final Thesis		10 th semeste
Master's Programme	Internship - International Exchange - project work at AAU		Internship - International Exchange - project work at AAU		9th semester
	Land Management	Measurement Science	Geoinformation Technology & Management	Property Economics*	8 th semester 7 th semester
Bachelor's Programme	Cadastral Management		Cadastral Management		6 th semester
	Land Surveying		Land Surveying		5th semester
	Large Scale Mapping		Large Scale Mapping		4th semester
	Spatial Planning & Land Use Management		Spatial Planning & Land Use Management		3 rd semester
helor's	Site & Residential Planning		Site & Residential Planning		2 nd semester
Bac	Maps & Spatial data		Maps & Spatial data		1st semester
			* In co-operation with Faculty of	Engineering LTH / Lund University	

In co-operation with Faculty of Engineering LIH / Lund University



Thank you for your attention